

The Town of Hilton Head Island **Community Services and Public Safety Committee** Regular Meeting Monday, February 22, 2021, 9:00 a.m. **REVISED AGENDA**

In accordance with the Town of Hilton Head Island Municipal Code Section 2-5-15, this meeting is being held virtually and can be viewed on the Town's Public Meeting Facebook page at <u>https://www.facebook.com/townofhiltonheadislandmeetings/</u>. Following the meeting, the video record will be made available on the Town's website at <u>https://hiltonheadislandsc.gov</u>.

- 1. Call to Order
- **2. FOIA Compliance -** Public notification of this meeting has been published, posted, and distributed in compliance with the South Carolina Freedom of Information Act and the requirements of the Town of Hilton Head Island.
- 3. Roll Call
- 4. Approval of Minutes

a. January 25, 2021

5. Citizen Comments

Citizens who wish to sign up for public comment participation during the meeting by phone, must call the Committee Secretary at 843-341-4770 no later than 12:00 p.m. on February 19, 2021. Citizens speaking during the public meeting will limit their comments to no longer than three (3) minutes and will conduct themselves in a manner appropriate to the decorum of the meeting, refraining from the use of profane, abusive or obscene language.

6. New Business

- a. Cross Island Parkway Right of Way Transfer
- b. 4th Quarter BCSO Crime Statistics

7. Unfinished Business

a. Sandalwood Apartments and Beaufort County Housing Authority Discussion

8. Adjournment

Public comments concerning agenda items can be submitted electronically via the Town's Virtual Town Hall public comment portal (<u>https://hiltonheadislandsc.gov/opentownhall/</u>). The portal will close at 4:30 p.m. on February 19, 2021. All comments will be provided to the committee members for review and made part of the official record.

Please note that a quorum of Town Council may result if four (4) or more of their members attend this meeting.



Town of Hilton Head Island Community Services & Public Safety Committee

Monday, January 25, 2021 at 9:00 am

MEETING MINUTES

Present from the Committee: William Harkins, David Ames, Tom Lennox, Tamara Becker

Present from Town Council: Alex Brown

Present from Town Staff: Josh Gruber, Scott Liggett, Jayme Lopko, Lindsey Rambow, Krista Wiedmeyer, Karen Knox

Others Present: Ahmad Ward, *Executive Director, Mitchelville Freedom Park*, Stefanie Nagid, *Passive Parks Manager – Beaufort County*

Present from Media: None

1. Call to Order

- 2. FOIA Compliance Public notification of this meeting has been published, posted, and distributed in compliance with the South Carolina Freedom of Information Act and the requirements of the Town of Hilton Head Island
- 3. Roll Call All members were present.

4. Approval of Minutes

November 23, 2020

Council Member Becker moved to approve the Minutes of November 23, 2020. Chairman Harkins seconded. The Minutes of November 23, 2020 were unanimously approved.

5. Citizen Comments

Public comments concerning today's Agenda items were to be submitted electronically via the Town's Open Town Hall Portal. The public comment period closed Friday, January 22, 2021 at 4:30 pm. At the conclusion of the Open Town Hall, there was one citizen comment. Citizens who wished to speak at the Meeting had to call in no later than noon on Friday, January 22, 2021 at noon. No citizens signed up to speak at the meeting.

6. Unfinished Business

7. New Business

a. Mitchelville MOA/Lease Update

Jayme Lopko stated you have before you the renewal of our Memorandum of Understanding (MOU) as well as the Lease for the Historic Mitchelville Freedom Park. Right now the MOU that we have with Mitchelville will be expiring on March 19, 2021 and it requires it to be reviewed prior to moving forward. The approval of the MOU is two-fold. 1) is to extend it for an additional two years; and 2) add in a management fee. We have a similar structure with the Coastal Discovery Museum and as you will recall the past four years we have paid Mitchelville \$100,000 to go towards the salary of the Executive Director as well as the Town

has been paying for the utilities. The intent of this was to put the lump sum of \$105,000 as a management fee to continue paying those costs and Mitchelville would then put the utilities into their name.

The Lease has been updated for two reasons as well: 1) we are eliminating the requirements of the submittal of the Master Plan and Business Plan because they were accepted and approved by Town Council on August 18, 2020; and 2) we have changed the requirements of the property to continue as a public park. As you will recall in the Master Plan there is the intent for Mitchelville when they get fully up and running to have the entrance to the Park gated where an admission fee would be paid thereby not really meeting the definition of what a public park should be. We have added that should the Town have the ability to relocate the public park, its amenities and water access to a different location then the public park use of that particular property could cease.

Those are the changes to the Lease and the MOU. Ahmad Ward, Executive Director of Mitchelville is available for questions as well.

Ahmad Ward said he had no extensive comments and just wanted to thank Town Council for its continued support of our project as we move closer to the goals of getting this very important project off the ground. For your benefit, we are beginning campaign management and so we are looking forward to be able to get into funding to start construction on the site as soon as humanly possible. We will keep you posted on that. No comments on the Lease, we agree to the Terms and it makes sense for us to move forward and they hopefully take control of the site to management it fully.

Council Member Ames said he has reviewed it and has been working with Mitchelville so I am in favor of this MOU.

Council Member Lennox stated this is a two-year extension of the existing MOU and I think that makes sense. That was our intent a couple of years ago. On paragraph 3 of the MOU as it pertains to maintenance, the Town is assuming that its cost and expense responsibility for janitorial, landscaping and general maintenance of the Park. That was our intent from the beginning as well. Paragraph 3c is talking about the Town will continue the 10-year capital improvement plan for the park. I think there is benefit in some sort of annual review of the status of that Plan less it gets away from us. I think that one of the things we may consider Mr. Chairman is either having that 10-year Plan come back to this Committee or to the Finance & Administrative Committee for an annual review at or about budget time each year. On paragraph 5 Operations, I am not sure I caught your comment Jayme about the rent of \$105,000 going to Coastal Discovery. Is that in addition to the \$100,000 for the Executive Director or does that include the \$100,000. Ms. Lopko said this is an agreement we mirrored from Coastal Discovery Museum. They receive a management fee for managing the Honey Horn property and so that is where this came from and the \$105,000 is going to Mitchelville for their management and payment of the utilities for the Historic Mitchelville Freedom Park. Council Member Lennox said he is unclear as to what the second sentence in paragraph 5a means. It starts......Mitchelville shall raise the balance of its operating budget as shown on its operating account profit and loss statement from sources other than the Town for the annual operating budget of Mitchelville. Ms. Lopko said it means that if there is funding needed above and beyond the \$105,000 that Mitchelville will be responsible for raising those funds.

Council Member Lennox asked what is the date of our last annual financial statement and do we get interims. Ms. Lopko said we do not get interims. Their budget year ends on December 31st and as of January 31st, they will send their statements to us. I have received

those from Mr. Ward and I have those for the past three years. Councilman Lennox asked if we have a statement from December 31, 2020. Ms. Lopko said she didn't believe she had received it yet and asked Mr. Ward if he had sent it. Mr. Ward said they are finalizing their end of year right now and you will get it as soon as we finish.

Chairman Harkins asked Council Member Lennox in his role as Chairman of the Finance Committee is it your recommendation that your Committee and Mr. Ward think of the value of an annual capital review. Council Member Lennox said he has seen Mr. Ward and his Boards work and I like it and would like to keep it at the fore in front of Council and if through the F&A Committee that absolutely is fine with me if Mr. Ward is fine with it as well. Mr. Ward said he would do whatever you need us to do.

Chairman Harkins said he sees the value of an interim statement as well.

Council Member Alex Brown said he is pleased with the dialogue so far and is just here in a supporting role today.

Council Member Ames moved to approve the MOU as submitted and forward it to Town Council for its full review. Council Member Becker seconded. The motion unanimously passed.

b. Ford Shell Ring Partnership

Jayme Lopko stated staff recommends the Committee forward a recommendation to Town Council authorizing the execution of a Joint Ownership and Operating Agreement that will allow the County to move forward with developing and permitting of the Ford Shell Ring property.

Stefanie Nagid, Passive Parks Manager for Beaufort County thanked the Committee for putting this on today's Agenda. To give you a little background, this property was copurchased 50/50 between the Town of Hilton Head Island and Beaufort County in 2003. It does protect a significant archeological structure. The Hilton Head Island Archeological Society is very interested in this property. I have been in communication with them for the last 3+ years and they are very supportive of this project. When the property was purchased there was actually an agreement made between the Town and the County that it would be opened up for passive recreation use and so when I was hired back in 2018 I went through several different agreements that the County had with multiple Towns, Cities and other organizations trying to get those agreements fulfilled. Obviously this one is 17 years in the making. We have just now started a conceptual plan to allow very basic earthen trail, an access area for minimal number of vehicles - probably up to five parking spaces, a trail kiosk, trail head entrance for pedestrian only and then a maintenance fencing and access gate on the back side for emergency vehicles, but also for any kind of maintenance that might be needed from the Town, from the County or from the Hilton Head Archeological Society who we would also enter into an agreement for interpretative tours. It is very basic and minimal. The original Agreement called for a future boat ramp but I am not in favor of that given the sensitivity of the site. However, if the Town of Hilton Head Island would still like to pursue that then we could definitely have more discussion about that. It is just such a small area and there is not a lot of room there for boats and trailers. So, unless it is in need on the Island then I think we could probably forego that part of the original agreement.

I do have funding through the Rural and Critical Lands Preservation Funds that was allocated to do these improvements so the County would be paying for the cost of the capital improvements and then part of the Intergovernmental Agreement or the Joint Operating Agreement would be if the Town could provide maintenance services with mowing the trail and trash pick-up. The County would be also long term responsible if something was damaged like if a fence got damaged, etc.

Chairman Harkins asked if we had some sense what the call would be in terms of our budgeting activity. Ms. Lopko said in speaking with Facilities Management for basically what we call mowing and blowing and clearing of the trail as well as the opening and closing of the gates would run about \$750/month.

Ms. Nagid stated it could be possible that we do an automatic timed gate so there wouldn't necessarily be a need for someone to go there every day and open and close at dawn or dusk.

Chairman Harkins said for the public who is tuned into this meeting, some may not understand the historical importance of this site. Chairman Harkins asked Ms. Nagid to give a brief comment on that. Ms. Nagid said they had someone come just before the pandemic and in the Fall of 2019 to do a survey of the Shell Ring. It is a Native American site and does look like it was more of a living quarters situation and not just something that where oysters were deposited. It was more like they were very specifically placed in order to be more of a permanent structure. We are still getting information from that researcher who was from New York. They are doing their thesis on the property and are supposed to be coming back after the pandemic in order to finish up their research and once we have that information there will be a report that we can share with everyone.

Council Member Ames thanked Ms. Nagid and said he is very excited about this. Council Member Ames asked when this dates back to. David Stott Gordon, President of the Hilton Head Chapter of the Archeological Society of South Carolina commented that the Ford Shell Rings are about 4,000 years old. Council Member Ames said he is glad they are putting a focus on it, but thinks that the capital investment is only half of the story. The uniqueness of Hilton Head's history is the other half and unless we have a plan where we are marketing this as a part of the collection of that history and the rest of the history, I think we are missing the boat. The point I am making is that it is good that we are adding this particular pearl to the necklace, but we ought to market the entire necklace so that when people are thinking about relocating to the Island or visiting the Island they are captivated by this very unique history. I think it is important for us as Council to be promoting this on the Town's web site encouraging the Chamber to speak to the history of the Island and in particular this very unique and when I say unique I am not sure that 1% of the people who come to the Island are aware of this connection to Indian history and the fact that we do have remnants of shell rings on the Island that could very well encourage people to come to the Island and see what is unique about this place. My point Mr. Chairman and to the rest of the Committee is that we have to make sure we tell the story in order to make our investment in the place worthwhile.

Council Member Lennox said he has not seen this site which confirms what Council Member Ames is saying. I will, however, take a look at it as quickly as possible. I think the \$750 a month in additional or existing maintenance expense is a small price to pay for a site as historical as this appears to be. I am definitely in favor of this joint effort with Beaufort County.

Council Member Becker said she wanted to say that this is an important project. Hilton Head is so rich in our history and every opportunity that we have to celebrate the depth of the roots here are certainly important. One of the things that comes to mind is a realization and I think we need to stay cognizant with the front of our mind as we begin to move forward and make decisions on each area of the Island that we impact that we too will be part of that

history generations and hundreds of years to come. When folks look back and see what we have done that there is something that they also want to celebrate. I just wanted to take a moment to say that and that we are part of history building as well in terms of what we plant on this Island and we need to be very careful and specific about it. I think we generally are but I think there are some places where we need to take our time and take a breadth and look at the development and the impact that we make for that historical tale.

Council Member Brown ties this project back to the core values of our Comprehensive Plan and working with the County would be inclusive. I am excited about that. Eventually it will also touch on our economy as all of our colleagues have said this is a very significant piece of history right here on Hilton Head which sets us aside from a lot of our resort competitors. Improving this area is definitely in our best interest. The other core value that I want to just touch on briefly is – I am not too sure of the process here but I feel obligated to speak on it is the infrastructure. I can appreciate the improvements that we are making and I understand that there is going to be some roadway improvements in that area. I have gotten several concerns from citizens in that area about the current drainage situation. The way that Squire Pope Road is configurated there is a lot of run off from that road and of course the development in that area onto individuals' properties. I can appreciate that once we start the improvements that our Engineers here at the Town and at the County will be taking a look at the particular site and making sure that it meets all of our current standards. However, I would ask that we take it a step further and consider a comprehensive study of the area and see how we can improve it. As Council Member Ames mentioned earlier, this is just the first step of this project. We need to be thinking more long term and if there are additional funds that are going to be needed and they may not be from the Town or from the County - it may be State infrastructure funds that could help us alleviate some of the current conditions. I would appreciate that we move in that direction.

Ms. Nagid said she wanted to note that as a Biologist am very aware of how impermeable surfaces effect drainage and water flow, especially in the Low Country and so just to assure all on this call it will be a permeable parking area as well as just an earthen trail. There will be no impermeable surfaces that would create any additional storm water runoff. We are also going to improve the entrance area where the culvert is. Right now there is kind of this swale between the road and the property that has a small culvert and that swale has kind of filled in a little bit. It is going to get improved right there at the entrance so it will have better drainage at least in front of our property.

Council Member Ames suggested including as part of the Motion a marketing plan or a plan that elevates this and other historic sites in the Community so that we are moving forward with that. Again, capital investment is about half and the other half is having people take advantage of what we have invested.

Council Member Ames moved that we move forward with the plans for the Ford Shell Ring and included in that a Marketing Plan of the site as well as other archeological sites on the Island. Council Member Becker seconded. Council Member Lennox said the idea of a Marketing Plan is a good one, but I think it should be consistent and parallel with the Parks & Recreation Master Plan. We have a very detailed Master Plan that we are going to be talking about later this week and I don't think we need a stand-alone Marketing Plan for archeological sites that are significant. If we can integrate that and include in the Motion something that says consistent with the recently completed Parks & Recreation Master Plan I think that then brings it under that umbrella. Council Member Ames revised his Motion to incorporate what Council Member Lennox said. Council Member Becker seconded the Revised Motion. Council Member Ames said I am trying to highlight the importance of the Town and the Chamber working together to tell the story of what this Island has to offer from a historical standpoint – not only a recreational one.

c. Sandalwood Apartments and Beaufort County Housing Authority Discussion

Chairman Harkins said Angela Childers, Beaufort County Housing Authority indicated her interest in serving as a resource as we enter this discussion. I do not see her on the screen yet, so let me share with you my conversation with her. In our last discussion on this subject, I think it was Mr. Ames that made the comment about Sandalwood that maybe it was not realistic to bit by bit try and repair the structure. It was probably in the best interests of sound planning to come up with a new structure. With that in mind, I asked Angela if she would map out in detail the process that she, working with HUD and others would have to follow to make that a reality. She agreed to come before us today with that outline and highlighting from her perspective how we join in the effort from a lobbying standpoint or otherwise to be helpful to bring that to a reality. If she does not come on board with that work product that she was going to share today, I will make sure it is distributed to all of Town Council as soon as I receive it.

That said, we did have an inspection report on the facility generated by Angela's operation and that has been shared with the Committee Members. I would like to begin with that.

Council Member Brown stated that if this was going to be a topic of concern moving forward he wanted someone from staff that is assigned to doing this type of work. The report that was sent over was very comprehensive and it included all of Beaufort County Housing Authority sites, not just Sandalwood. It took a bit of time to try and scrub through it. As an overview there are a couple things that need to be pointed out. There were several areas of deficiency and according to their scoring system, the structures in at least two cases were scored in a negative fashion with zero being baseline as the worst there were areas well below zero. The report that we received was a 2019 assessment. I am assuming that the 2020 is still being developed. Nevertheless, when you take the overall score of a 63 what HUD deems to be a danger score is 59. We are four points off at the moment. I will make a very educated assumption here that within a year's time we may be even closer to that 59 that HUD would deem a danger zone. The report does support what Mr. Ames said at the last meeting that we may be too far gone as far as repair of this structure. I think it is something that we need to be more expeditious in trying to resolve because every day that goes by is just another day of us not bringing any relief to our residents in that area. I understand at this point it will a good bit of time and process that the Housing Authority has to go through with HUD. You pile on top of that construction, we are talking perhaps 5-6 years in getting relief. The people that live in that area need a voice and being that it does reside in our Township, I think it needs to be a priority of ours to assist the Housing Authority in whatever way possible to get this done as soon as possible. HUD typically does just a sampling of apartments from what I understand so that not every apartment is reviewed. If you use the ratio of how many apartments were deemed in very bad shape vs. the potential, the report will come back in a more negative fashion than is all ready presented.

Chairman Harkins said he had two points of thought – one is I think we all can agree that the ultimate solution is a new product in the Town. If that is the case then following the rules of HUD which on a practical level we are probably not going to change. For the HUD professionals to lay before us and this is what I am asking Angela to do – lay before us a chart that will from start to finish outline in detail who has to do what to make this happen and then to insert what role we might play ourselves and what role we might play encouraging others to join the bandwagon. The other train of thought is and Alex your point is well taken that if we are dealing with the federal government we are harnessed with a

very laborious effort that will consume a lot of time. What can we do in the meantime to help encourage an improvement to the extend that is realistic on a short-term basis. I do not have any answers for that right now.

Council Member Ames said you have outlined the sequence - 1) we have interim maintenance challenges that we need to deal with; 2) we have an opportunity to completely refresh the housing opportunities for the people who live there and benefit the broader community. I am aware of money that Provident Presbyterian Church has been raising and has already contributed to the upgrading of the maintenance challenges at Sandalwood. I think there are other people in the community who might want to participate in that. I think a natural conversation to have is with the Community Foundation of the Low Country, but I know they are somewhat ham strung and have to give money to 501C3's and not government agencies. I do think there is an opportunity there because of the new Chairman and President and I think we should be encouraging that to happen. The Town of Hilton Head has a vested interest in doing something about this project for a variety of reasons that we are all aware of. I think there is a partnership opportunity and responsibility there for the Town. Certainly the Beaufort County Housing Authority is the mechanism through HUD for things to happen. I am under the impression if not conclusion that we should be advocating very strongly for that project to be demolished and rebuilt in keeping with our community standards as well as for the benefit of the people who live there and perhaps other people who might be able to live there in the future. The model that I am wondering about is whether or not the Town or State can take the lead role of redeveloping the property and then turning it over to the Housing Authority. I do not know if that would expedite the renewal of the property or not, but I know that the models in the nature conversancy for instance where certain kinds of funds are used to secure land and then turned over permanently to another organization. My position here is that the Town has an active role to play to push forward a solution to upgrade the housing and eventually replace the housing on the Sandalwood property. This obviously fits into the broader challenges of Workforce Housing and housing for the community generally on Hilton Head Island. I think it is a part of the solution.

Council Member Lennox started by saying he is looking at the three-page Sandalwood Inspection Data Report and I am not sure what I am looking at. It doesn't look good, but nothing seems to reconcile on it. If there is a more complete report I sure would like to see it because I cannot make any sense out of the report I am looking at. Secondly, we are in a really awkward situation as the living conditions at Sandalwood do not represent what we would expect in terms of quality of life on Hilton Head Island. We have no status in this issue. This clearly is a state authority and federal government program that is responsible for maintaining and operating this program. That said, this cannot be the only one like this region wide, state wide or certainly nationwide. Josh, I wonder if there are other local governments or municipalities that have had situations similar to this where there has been a federal project that has maintained and operated by the federal government that has fallen into serious disrepair to the extent that there are life threatening deficiencies. And if so, what did they do. I really believe that this is not the first time that this has happened and that a lot of other municipalities have had to deal with something similar. Lastly, I do agree that this is part of Affordable Housing on the Island and I tend to agree that probably the most efficient way to deal with it would be to raise the project and rebuild it but I recognize that in so doing that, we are putting the people that are currently tenants out of the house. We are taking their lifestyle and living quarters away. What is going to happen to them while whoever rebuilds Sandalwood.

Council Member Becker said that the project over at Sandalwood is in the Town of Hilton Head it is private property that has been purchased by Beaufort County Housing Authority and run by a federal organization to provide housing. I have gone out and witnessed the housing personally and it is substandard in many respects. I also agree that what we see is dated and I believe Alex when we met we were to receive a current report that was just being completed. I look forward to seeing that. I also look forward to hearing what Ms. Childers has to say with regard to all of this. When we spoke to her as I recall, the idea of tearing down a portion and rebuilding of that property was feasible. There were accommodations that have to be made as they go through the process and did their work to bring it up to living standards that are acceptable and certainly represent a quality of life and Hilton Head Island's values. Having said all of that, the other guestion that came to mind as I read the report that we were provided, there are some conditions there that look as though they are dangerous to life e.g., fire issues and people being able to get out safely. I think those are things that the Town can have an immediate impact on and I would ask that if we haven't that we revisit that and see if we can make a change and see that everyone is safe while details of the rest is worked out.

Chairman Harkins said at the pleasure of the Committee and Mr. Brown, I would like each of you to take on a homework assignment and create an outline that we could present to Ms. Childers and that, combined outline would in fact be the agenda for a singular focus meeting on the subject with her. I would like to ask Josh from a facilities standpoint and Code Enforcement standpoint to reach out to whomever at the Town to give an as is assessment of the physical condition, if possible. Then I think we can have a very organized presentation. My goal would be to start to get a short-term plan together and a long-term plan recognizing that we are a local government working with state and federal organizations and also recognizing as Mr. Lennox said what is going on here does not reflect what we want in the community, does not reflect well on our image and it needs whatever help we can generate to correct this situation.

Council Member Ames said in addition to what you asked Josh to research, I would be very interested in knowing whether or not another jurisdiction put in such a place as we find ourselves found a way for another developer or another agency or another source or money to expedite the construction of a project and then turn it over to the Housing Authority. I think there is an opportunity there on that site for us to encourage that to happen but it would obviously depend on Beaufort County Housing Authority's willingness to discuss it.

Council Member Brown stated he appreciates the steps forward that you are describing, I am just wondering if the meeting that we have with Beaufort County Housing Authority would not only include the Executive Director, but potentially some Board members. Chairman Harkins thought that was an excellent idea.

Council Member Lennox said we have to be sensitive to where we are stepping. It is my understanding that the Housing Authority is an organization that reports up through County Council. To the extent that the Authority has direct reporting or accountability to an entity it makes good sense for us to have that entity part of any and all discussions that we have with the Authority.

Chairman Harkins said the start point is a clear definition of the statement of the problem, the clear understanding of what the issues are and then with that understanding look at the myriad of individuals of agencies that we have to go through to get change. A clear assessment of the issue – what is behind the 69 that Alex mentioned. I think that creates

the burning platform and it also says these are now places that any of us would want to live in. These are places that we don't want others to have to live in.

I think at our next Town Council we should share that this is work in progress and to keep this on track we should also create a calendar of activities so we stay on track here. Council Member Lennox said he has not been part of any discussions or meetings that we have had with Angela as head of the Authority. If we went to Angela and simply asked her the question does Sandalwood meet your safety and facilities standards, what would she say. Chairman Harkins said the immediate next step would be to invite Angela to a session with all of us and the work product coming from that would be an outline of activities that we could jointly participate in. Council Member Brown said this situation is huge in terms of the magnitude of what it would take to get it right and a lot of times when you are in that type of environment, and you are the Agency that may not necessarily be able to do anything about it right at the moment, you may find pointing outward instead of inward more often. That is just the attitude that I have got thus far and I am hoping that it will change. That is the whole intent here is to hit the reset button and let's change the dialogue and change the discussion. I am not interested in pointing fingers at anyone, I am interested in us collectively as a Town, the residents that live there, the Housing Authority and HUD point together at the solution. That is important that we go in that direction. Council Member Ames said he goes along with what you are proposing, but with a suggestion that you add the Chairman of the Board of the Housing Authority and Ron Ianoale who is the Hilton Head Representative on the Housing Authority in that meeting. Chairman Harkins said it is really important and clearly our discussion right now as we plan for a process going forward will be enhanced dramatically by having Angela at a meeting like this.

8. Executive Session

At 10:10 a.m. Chairman Ames moved to adjourn to Executive Session to discuss the reappointment of the Town's representative to the County Airports Board. Council Member Lennox seconded.

9. Adjournment

At 10:20 am, the Committee returned to Open Session. Chairman Harkins said no action was taken in Executive Session. Council Member Ames moved to adjourn. Council Member Lennox seconded.

Submitted by:

Karen D. Knox

Approved: _____

BEAUFORT COUNTY SHERIFF'S OFFICE

UNIFORM CRIME REPORT



TOWN OF HILTON HEAD 4TH QUARTER 2020

DATA SOURCE/CRITERIA

All law enforcement agencies in the state compile incident-based data on crimes occurring in their jurisdiction. While one incident can result in multiple offenses being tracked in the local system, only data that meets the national criteria is forwarded to the SC Law Enforcement Division.

Currently if a burglary is reported and property stolen, two offenses are tracked locally but only the major crime, burglary, is reported using the South Carolina Incident-Based Reporting System. This data is collected by SLED and then forwarded to the FBI, which administers the Uniform Crime Reporting (UCR) program.

The Beaufort County Sheriff's Office will begin using the UCR criteria to account for crime in this report so that it will more closely match the data published by the FBI.

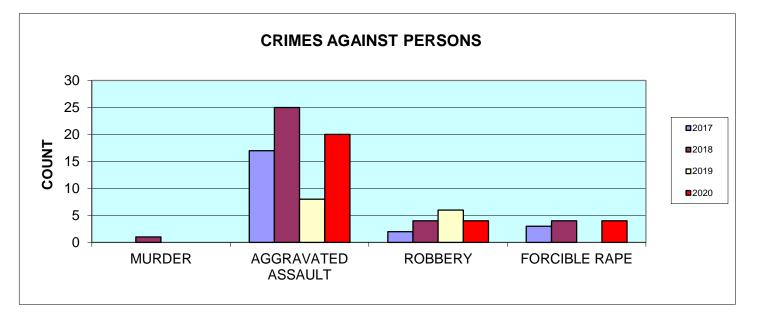
Crimes Against Persons will include Murder, Aggravated Assault, Robbery and Forcible Rape.

Crimes Against Property will include Burglary, Larceny and Auto Theft. Vehicle Collisions will remain the same as they are not reportable UCR crimes.

This report is based only on the crimes that occurred on Hilton Head Island.

CRIMES AGAINST PERSONS

CRIMES AGAINST PERSONS	4TH QTR	4TH QTR	4TH QTR	4TH QTR
	2017	2018	2019	2020
MURDER	0	1	0	0
AGGRAVATED ASSAULT	17	25	8	20
ROBBERY	2	4	6	4
FORCIBLE RAPE	3	4	0	4
TOTAL	22	34	14	28



These statistics are compiled using the following Uniform Crime Reporting (UCR) criteria:

Murder and non-negligent manslaughter: The willful killing of one human being by another. Any death due to injuries received in a a fight, quarrel, assault or commission of a crime is classified in this category.

Aggravated Assault: An unlawful attack by one person upon another wherein the offender uses a weapon or displays it in a threatening manner, or the victim suffers obvious severe or aggravated bodily injury (involving apparent broken bones, loss of teeth, possibly internal injury, severe laceration, loss of consciousness due to injury, etc.)

Robbery: Taking or <u>attempting</u> to take, under confrontational circumstances, anything of value from another person by <u>force or threat of force</u> or violence and/or by putting the victim in fear of immediate harm.

Forcible Rape: Any sexual act directed against another person, forcibly and/or against the persons will; or not forcibly or against the person's will where the person is unable to give consent. A person may **unable** to give consent due to: very young or very old, mental or physical incapacity, intoxication, the influence of drugs.



5J01

5111

11/22/20

12/20/20

20S260688

20S281264

Beaufort County Sheriff's Office Crimes Against Persons (IBR) Hilton Head

319 CEASAR PL; ALLENWOOD; U:0000014

95 ALFRED LN; U:46

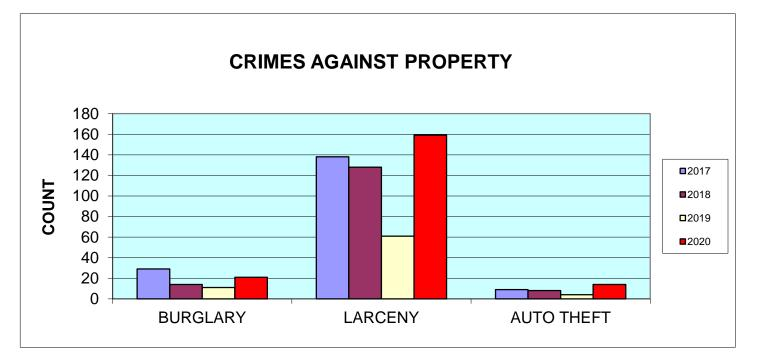
		<u>Grid</u>	<u>Date</u>	<u>Case Number</u>	Address
Z11A	CSC - For	cible Rape		4	
		5G02	10/12/20	20S231313	25 HOSPITAL CENTER BLVD; HH HOSPITAL
		5101	10/19/20	20S236242	7 TRINH PALACE WAY
		5B04	10/26/20	20S241277	79 POPE AVE #16C; COURTYARD MARRIOTT
		5Q02	11/2/20	20S246381	70 SHELTER COVE LN #G; BEAUFORT COUNTY SHERIFFS OFFIC
				_	
Z120	Robbery			4	
		5F08	11/9/20	20S251795	11 SOUTHWOOD PARK DR #89; HILTON HEAD GARDENS; U:72
		5F08	11/21/20	20S259741	11 SOUTHWOOD PARK DR; HH GARDENS

	<u>Grid</u>	<u>Date</u>	<u>Case Number</u>	Address
Z13A	Assault, Aggravated		20	
	, 1004411, , 1991414104			
	5C03	10/1/20	20S223393	845 WILLIAM HILTON PKWY; DOCTORS CARE
	5F05	10/6/20	20S227067	96 MATHEWS DR #83; WOODLAKE VILLAS; U:80
	5A24	10/15/20	20S233319	104 CORDILLO PKWY #D1; HEDGES
	5103	10/25/20	20S240339	MARSHLAND RD / AIKEN PL; U:0000016
	5J01	10/28/20	20S242671	3 SULLIVANS LN; CAROLINA ISLES
	5F08	10/30/20	20S244641	11 SOUTHWOOD PARK DR #26; HILTON HEAD GARDENS; U:46
	5F01	11/2/20	20S246486	100 MATHEWS DR; HERON LAKE
	5B	11/3/20	20S247494	11 SOUTHWOOD PARK DR; HH GARDENS; unit 6
	5E01	11/8/20	20S250695	85 FOLLY FIELD RD #145; ISLAND CLUB WATERWAY VILLAS; U:00000
	5103	11/9/20	20S251818	50 MARSHLAND RD #11; BRIDGETOWN APARTMENTS; U:36
	5F08	11/16/20	20S256263	11 SOUTHWOOD PARK DR; HH GARDENS
	5F08	11/16/20	20S256263	11 SOUTHWOOD PARK DR; HH GARDENS
	5B11	11/25/20	20S262712	21 LAGOON RD #B2H; SANDS VILLAGE
	5101	11/26/20	20S263676	380 MARSHLAND RD; #B32
	5F04	11/27/20	20S264257	400 WILLIAM HILTON PKWY #32; OAKS
	5111	12/4/20	20S269465	61 ALFRED LN
	5G01	12/7/20	20S271805	11 PALM TREE PL; U:0000014
	5K01	12/13/20	20S275733	10 HOLLYBERRY LN; SEA PINES
	5Y02	12/18/20	20S279646	WILLIAM HILTON PKWY / SINGLETON BEACH RD
	5B01	12/21/20	20S281502	DUNE LN

Grand Total Crimes Against Propety: 28

CRIMES AGAINST PROPERTY

CRIMES AGAINST PROPERTY	4TH QTR	4TH QTR	4TH QTR	4TH QTR
	2017	2018	2019	2020
BURGLARY	29	14	11	21
LARCENY	138	128	61	159
AUTO THEFT	9	8	4	14
TOTAL	176	150	76	194



Burglary/Breaking & Entering: The UNLAWFUL ENTRY into a building or other <u>structure</u> with the <u>intent</u> to commit a serious crime or theft.

Structure: A structure is defined as a building or walled enclosure which can be enclosed on all sides by closing doors or windows.

Motor vehicles, motor homes, trailers and other mobile property are <u>NOT</u> structures. Some mobile property may be made immobile.

Larceny: The unlawful taking of property from the possession or constructive possession of another person. Types of larceny include: pocket picking, purse snatching, shoplifting, theft from a building theft from coin operated machine or device, theft from a motor vehicle, theft of motor vehicle parts and thefts from enclosures, etc, and from residences where **no unlawful entry** of a structure is involved.

Motor Vehicle Theft: Theft of a motor vehicle. This <u>does not</u> include using a motor vehicle without the expressed consent of the owner.



Beaufort County Sheriff's Office Crimes Against Property (IBR) Hilton Head

	Grid	<u>Date</u>	Case Number	Address
Y23F	Attempted B&E Auto/	No Theft	22	
	5F05	10/1/20	20S223353	96 MATHEWS DR #80; WOODLAKE VILLAS
	5H01	10/13/20	20S231714	17 RICHFIELD WAY; INDIGO RUN
	5E01	10/25/20	20S240470	45 FOLLY FIELD RD #30B; FIDDLERS COVE
	5Q01	10/27/20	20S241817	45 QUEENS FOLLY RD; QUEENS GRANT; PALMETTO DUNES; APT 59
	5F05	10/28/20	20S242628	96 MATHEWS DR; WOODLAKE VILLAS; unit 23
	5D01	11/4/20	20S247991	51 CRAB LINE CT; U:5
	5D01	11/4/20	20S248207	45 CRAB LINE CT
	5R01	11/7/20	20S250261	2 OGLETHORPE LN; PALMETTO HALL
	5R01	11/7/20	20S250289	25 TUCKER RIDGE CT; PALMETTO HALL
	5R01	11/7/20	20S250303	238 FORT HOWELL DR; PALMETTO HALL
	5R01	11/7/20	20S250435	2 CHERRY HILL LN; PALMETTO HALL
	5103	11/16/20	20S255860	76 VICTORIA SQUARE DR; VICTORIA SQUARE; INDIGO RUN
	5A01	11/17/20	20S256879	8 LAUREL LN
	5A26	11/17/20	20S257064	19 LEMOYNE AVE #15; OCEAN BREEZE
	5H01	12/19/20	20S280304	40 LANCASTER PL; INDIGO RUN; INDIGO RUN
	5K01	12/21/20	20S281617	9 DUCK HAWK RD; SEA PINES
	5L01	12/24/20	20S283864	24 GLOUCESTER RD; SHIPYARD
	5L01	12/24/20	20S283891	4 QUINCY LN; SHIPYARD
	5L01	12/24/20	20S283893	1 QUINCY LN; SHIPYARD
	5L01	12/24/20	20S283896	113 SHIPYARD DR #197; GREENS; SHIPYARD
	5L01	12/24/20	20S283906	32 GLOUCESTER RD; SHIPYARD
	5C01	12/30/20	20S288236	14 GOLDFINCH LN; CEDAR WOODS

	Grid	<u>Date</u>	Case Number	Address
Z220	Burglary/B&E		21	
	5G07	10/4/20	20S225378	95 MATHEWS DR #E1; RILEYS PUB; PORT ROYAL PLAZA; U:0000051
	5K02	10/18/20	20S235178	5 FOX LN; SEA PINES
	5Q01	10/27/20	20S241830	1 SEA LN #A; PALMETTO DUNES; U:0000046
	5103	11/9/20	20S251818	50 MARSHLAND RD #11; BRIDGETOWN APARTMENTS; U:36
	5K01	11/13/20	20S254211	29 WISTERIA LN; SEA PINES
	5B01	11/21/20	20S260063	19 DUNE LN; U:58
	5D01	11/23/20	20S261296	14 WHELK ST
	5J11	12/2/20	20S267972	121 MARSH POINT DR; MARSH POINT
	5B	12/10/20	20S273457	51 CRAB LINE CT; U:7
	5D01	12/10/20	20S273690	99 SANDCASTLE CT; SANDCASTLES BY THE SEA
	5C01	12/11/20	20S274608	74 POINT COMFORT RD; ASHTON COVE; U:28
	5C02	12/12/20	20S274812	900 WILLIAM HILTON PKWY; LEGENDARY GOLF
	5C05	12/12/20	20S274903	890 WILLIAM HILTON PKWY #85; FRESH MARKET SHOPPES
	5A25	12/12/20	20S274988	137 CORDILLO PKWY #7009; TREETOPS
	5F01	12/13/20	20S275803	2 MARSHLAND RD #5; DR JOHNATHAN SACK
	5C01	12/17/20	20S278546	93 ARROW RD; SIGNES/BAKERY
	5A18	12/21/20	20S281852	23 S FOREST BEACH DR #355; SEASIDE VILLAS; U:12
	5H01	12/22/20	20S282734	8 VENTURA LN; INDIGO RUN
	5L01	12/24/20	20S283864	24 GLOUCESTER RD; SHIPYARD
	5L01	12/27/20	20S285949	4 NARRAGANSET LN; SHIPYARD
	5J13	12/28/20	20S286692	2600 MAIN ST #105; OSPREY VILLAGE/CLUB SEATS/CROSSFIT

Z23B Larceny - Purse Snatching			1	
	5G08	11/4/20	20S248109	437 WILLIAM HILTON PKWY #A; SUBWAY; U:8

	Grid	<u>Date</u>	Case Number	Address
Z23C	Larceny - Shoplifting		6	
	5H05	10/12/20	20S231291	20 HATTON PL #100; WALGREENS
	5B02	11/27/20	20S264332	1031 WILLIAM HILTON PKWY #GPUMP; SPEEDWAY
	5Q04	12/3/20	20S268551	28 SHELTER COVE LN; BELK
	5G01	12/15/20	20S277213	421 WILLIAM HILTON PKWY #STORE; SPEEDWAY
	5H04	12/19/20	20S280426	25 PEMBROKE DR #WMART; WALMART
	5A	12/19/20	20S280434	11 PALMETTO BAY RD #1; STAPLES
Z23D	Larceny - Theft from E	Building	17	
		0		
	5E02	10/11/20	20S230460	40 FOLLY FIELD RD #CO114; HILTON HEAD BEACH AND TENNIS O
	5M01	10/19/20	20S235989	64 YORKSHIRE DR; WEXFORD
	5J01	10/20/20	20S236468	43 SUNDAY FORD DR; OLA AND SUNDAY MOBILE HOME PARK
	5G02	10/23/20	20S238883	25 HOSPITAL CENTER BLVD; HH HOSPITAL
	5A28	10/25/20	20S240421	35 DEALLYON AVE #443; SR HOTEL
	5P01	10/30/20	20S244412	11 TRIMBLESTONE LN; LONG COVE CLUB
	5M01	10/31/20	20S245236	23 BRIDGETOWN RD; WEXFORD
	5G02	11/12/20	20S253445	25 HOSPITAL CENTER BLVD; HH HOSPITAL
	5H01	11/12/20	20S253529	39 SUSSEX LN; INDIGO RUN
	5F01	11/13/20	20S254696	ISLAND DR / INDIAN TRL; U:19
	5L01	11/16/20	20S256106	200 COLONNADE RD; COLONNADE CLUB; SHIPYARD
	5H06	11/16/20	20S256208	4 INDIGO RUN DR; PRESERVE AT INDIGO RUN
	5C23	11/18/20	20S257448	12 PARK LN #OFFIC; PARK LANE HOTEL AND SUITES
	5C02	11/20/20	20S258925	2 PARK LN
	5A01	11/24/20	20S261951	51 S FOREST BEACH DR; MARRIOTT GOR
	5B04	11/26/20	20S263734	79 POPE AVE #16C; COURTYARD MARRIOTT
	5F07	12/21/20	20S281648	8 SOUTHWOOD PARK DR #145; SANDALWOOD TERRACE

Z23F Larceny - Theft from Motor Vehicle 70

5F05	10/1/20	20S223348	96 MATHEWS DR #92; WOODLAKE VILLAS
5F05	10/1/20	20S223375	96 MATHEWS DR #85; WOODLAKE VILLAS
5F08	10/1/20	20S223463	11 SOUTHWOOD PARK DR #70; HILTON HEAD GARDENS; U:0000016
5F05	10/1/20	20S223861	96 MATHEWS DR #158; WOODLAKE VILLAS
5E01	10/2/20	20S224336	40 FOLLY FIELD RD; HH BEACH AND TENNIS UNIT A303
5G01	10/4/20	20S225589	8 HUNTER RD #M; U:10
5101	10/5/20	20S226288	90 TIDEWATER MNR; TIDEWATER
5B01	10/7/20	20S227395	3 DOVE ST
5N04	10/7/20	20S227743	9 WIMBLEDON CT; LYONS; PORT ROYAL PLANTATION;UNIT 2
5A44	10/9/20	20S229146	10 N FOREST BEACH DR; SUNCOM/ATT 10 N FOREST BEACH;
5D01	10/10/20	20S229499	89 SANDCASTLE CT; SANDCASTLES BY THE SEA
5D01	10/10/20	20S229530	29 SANDCASTLE CT; SANDCASTLES BY THE SEA
5N04	10/10/20	20S229866	9 WIMBLEDON CT #8; LYONS; PORT ROYAL PLANTATION
5104	10/13/20	20S231865	7 MARSHLAND RD
5J14	10/14/20	20S232184	200 MUSEUM ST #OFFIC; SIMPLE REWARDS INN; HILTON HEAD PLAI
5J14	10/14/20	20S232184	200 MUSEUM ST #OFFIC; SIMPLE REWARDS INN; HILTON HEAD PLAI
5U01	10/14/20	20S232262	36 KNOLLWOOD DR; HILTON HEAD PLANTATION
5111	10/16/20	20S234011	40 ALFRED LN
5F04	10/18/20	20S235277	400 WILLIAM HILTON PKWY #81; OAKS; U:0000016
5N04	10/20/20	20S236498	14 WIMBLEDON CT #504; OCEAN PALMS VILLAS
5N04	10/20/20	20S236782	14 WIMBLEDON CT #701; OCEAN PALMS VILLAS; PORT ROYAL PLAN
5D01	10/21/20	20S237181	49 CRAB LINE CT
5N04	10/25/20	20S240497	9 WIMBLEDON CT #8; LYONS; PORT ROYAL PLANTATION
5N04	10/25/20	20S240528	14 WIMBLEDON CT #136; OCEAN PALMS VILLAS; PORT ROYAL PLAN
5Q01	10/27/20	20S241989	25 MOORING BUOY #819; OCEAN COVE CLUB; PALMETTO DUNES
5C03	10/27/20	20S242104	825 WILLIAM HILTON PKWY; CIRCLE K CONVENIENCE STORE
5Q01	10/28/20	20S242526	5 HAUL AWAY #45; HICKORY COVE VILLAS; PALMETTO DUNES
5D01	10/28/20	20S242774	49 CRAB LINE CT
5E01	10/29/20	20S243564	85 FOLLY FIELD RD #4103; ISLAND CLUB NEPTUNE BLDG 4000
5103	11/1/20	20S245820	18 VICTORIA SQUARE DR; VICTORIA SQUARE; INDIGO RUN
5D01	11/4/20	20S248078	5 COLLIER CT

<u>Grid</u>	Date	Case Number	Address
5E01	11/4/20	20S248205	85 FOLLY FIELD RD; ISLAND CLUB
5101	11/7/20	20S250288	9 OAK MARSH DR; OAK MARSH
5R01	11/7/20	20S250375	17 TUCKER RIDGE CT; PALMETTO HALL
5R01	11/7/20	20S250435	2 CHERRY HILL LN; PALMETTO HALL
5N04	11/11/20	20S252727	14 WIMBLEDON CT #113; OCEAN PALMS VILLAS; PORT ROYAL PLAN
5D01	11/11/20	20S252757	91 SANDCASTLE CT; SANDCASTLES BY THE SEA
5K01	11/11/20	20S252778	13 SEASIDE SPARROW; SEA PINES
5K01	11/11/20	20S252792	13 SEASIDE SPARROW; SEA PINES
5E01	11/14/20	20S255017	21 OLEANDER ST
5103	11/16/20	20S255726	86 VICTORIA SQUARE DR; VICTORIA SQUARE; INDIGO RUN;
5103	11/16/20	20S255837	78 VICTORIA SQUARE DR; VICTORIA SQUARE; INDIGO RUN
5A01	11/17/20	20S256799	101 WOODHAVEN DR #B48; WOODHAVEN VILLAS
5A01	11/18/20	20S257444	1 DOGWOOD
5A01	11/18/20	20S257620	10 LAUREL LN
5Q01	11/19/20	20S258295	7 CARNOUSTIE RD; FAZIO CLUBHOUSE; PALMETTO DUNES
5A01	11/20/20	20S259007	16 SEA OAK LN
5N04	11/23/20	20S261049	9 WIMBLEDON CT #2; LYONS; PORT ROYAL; PORT ROYAL VILLAGE;
5D01	11/23/20	20S261338	9 SINGLETON BEACH PL
5B01	11/24/20	20S262178	6 LAGOON RD #6; ROLLERS LIQUOR AND PARTY STORE
5B01	11/25/20	20S262669	72 DUNE LN
5B01	11/25/20	20S262686	72 DUNE LN
5B01	11/25/20	20S262698	6 KINGFISHER ST
5B01	11/25/20	20S262756	72 DUNE LN
5B01	11/25/20	20S262863	1 IBIS ST
5111	12/5/20	20S269982	63 ALFRED LN; U:0000057
5111	12/5/20	20S269982	63 ALFRED LN; U:0000057
5D01	12/7/20	20S271293	604 WILLIAM HILTON PKWY
5101	12/12/20	20S274919	93 THOMAS COHEN DR; U:19
5H01	12/19/20	20S280292	32 SUSSEX LN; INDIGO RUN
5K01	12/21/20	20S281747	6 BRADDOCK BLUFF DR #1661; BLUFF VILLAS; SEA PINES
5H01	12/21/20	20S281856	5 VENTURA LN; INDIGO RUN; U:0000109
5L01	12/24/20	20S283789	55 BARCELONA DR #284; BRIGANTINE QUARTERS; SHIPYARD
5L01	12/24/20	20S283865	22 GLOUCESTER RD; SHIPYARD

<u>Grid</u>	<u>Date</u>	<u>Case Number</u>	Address
5L01	12/24/20	20S283901	5 NARRAGANSET LN; SHIPYARD
5L01	12/24/20	20S283973	113 SHIPYARD DR #106; GREENS; SHIPYARD
5G01	12/26/20	20S285181	36 HUNTER RD; CAR WASH; U:19
5E02	12/28/20	20S286414	40 FOLLY FIELD RD #AB136; HILTON HEAD BEACH AND TENNIS A; HI
5D01	12/30/20	20S288052	50 STARFISH DR #510; SEA CLOISTERS
5C01	12/30/20	20S288226	4 BAY PINES DR; BAY PINES; U:12

Z23G Larceny - Theft Motor Vehicle Parts 7

5G01	10/3/20	20S224723	45 FERGUSONS LN; U:22
5A24	11/2/20	20S246525	104 CORDILLO PKWY #L10; CORDILLO COURTS
5101	11/7/20	20S250442	90 TIDEWATER MNR; TIDEWATER
5H03	11/17/20	20S256745	45 PEMBROKE DR #140; PUBLIX ON PEMBROKE DRIVE; Publix
5A40	11/25/20	20S262833	51 S FOREST BEACH DR #8911; MARRIOTT GRANDE OCEAN RESOR
5A01	12/17/20	20S278795	11 LEMOYNE AVE #3302; BEST WESTERN
5J11	12/26/20	20S285053	331 MARSH POINT DR; MARSH POINT

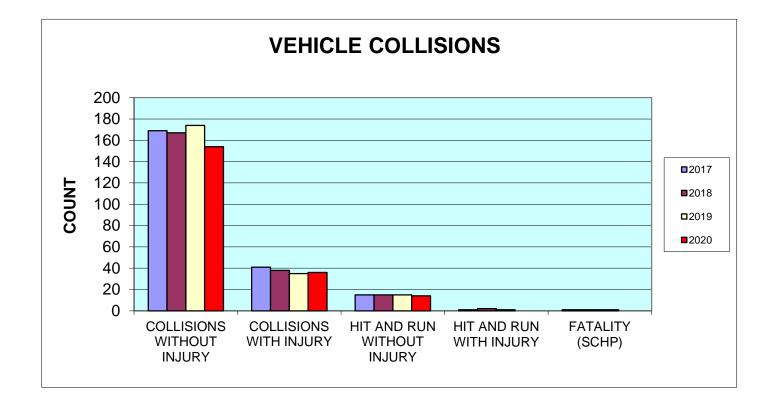
	<u>Grid</u>	<u>Date</u>	Case Number	Address
Z23H La	arceny - All Other		36	
	5B01	10/5/20	20S226088	53 DUNE LN
	5F07	10/5/20	20S226286	8 SOUTHWOOD PARK DR #105; SANDALWOOD TERRACE
	5B03	10/8/20	20S228311	1 N FOREST BEACH DR #1K9; COLIGNY PLAZA
	5101	10/9/20	20S228836	83 THOMAS COHEN DR
	5C01	10/12/20	20S230963	110 ARROW RD #B; HALLMARK CARPET
	5A12	10/12/20	20S231114	26 S FOREST BEACH DR #50; SURF COURT
	5J20	10/13/20	20S231810	20 WILBORN RD; ISLAND RECREATION CENTER
	5Q08	10/15/20	20S233531	23 OCEAN LN #SOUTH; OMNI HILTON HEAD OCEANFRONT RESORT
	5103	10/17/20	20S234901	50 MARSHLAND RD #18; BRIDGETOWN APARTMENTS
	5N04	10/21/20	20S237281	30 WIMBLEDON CT #B4; LINKS; PORT ROYAL PLANTATION
	5N04	10/21/20	20S237361	9 WIMBLEDON CT #3; LYONS; PORT ROYAL PLANTATION
	5U02	10/21/20	20S237511	7 WATERWAY LN; SKULL CREEK MARINA; HILTON HEAD PLANTATIO
	5Y02	10/22/20	20S238021	663 WILLIAM HILTON PKWY; HH RESORT
	5N04	10/25/20	20S240461	14 WIMBLEDON CT #112; OCEAN PALMS VILLAS; PORT ROYAL PLAN
	5Q01	10/27/20	20S241972	12 DUNE HOUSE LN; BEACH VILLAS; PALMETTO DUNES
	5G08	11/4/20	20S248109	437 WILLIAM HILTON PKWY #A; SUBWAY; U:8
	5X01	11/5/20	20S248873	35 WIDEWATER RD; SPANISH WELLS PLANTATION
	5H01	11/5/20	20S248963	46 WEDGEFIELD DR; INDIGO RUN
	5J01	11/5/20	20S248982	421 SQUIRE POPE RD; BAYSHORE RETIREMENT COMMUNITY; HILT(
	5F07	11/6/20	20S249598	8 SOUTHWOOD PARK DR #132; SANDALWOOD TERRACE; U:0000036
	5B01	11/6/20	20S249658	101 POPE AVE #C; COLIGNY
	5B01	11/6/20	20S249694	17 AVOCET RD
	5G01	11/9/20	20S251551	78 BEACH CITY RD; PRIME STORAGE
	5103	11/12/20	20S253609	6 VICTORIA SQUARE DR; VICTORIA SQUARE; INDIGO RUN
	5103	11/16/20	20S255911	2 VICTORIA SQUARE XING; VICTORIA SQUARE; INDIGO RUN
	5B01	11/17/20	20S256820	1 N FOREST BEACH DR; COLIGNY PLAZA
	5B01	11/20/20	20S259325	69 POPE AVE; AUNT CHILADAS
	5B	11/20/20	20S259355	45 PEMBROKE DR #140; PUBLIX ON PEMBROKE DRIVE
	5C05	11/23/20	20S261522	890 WILLIAM HILTON PKWY #25; FRESH MARKET SHOPPES; PIZZA H
	5B08	11/30/20	20S266347	37 NEW ORLEANS RD #O; ORLEANS PLAZA
	5Q05	11/30/20	20S266377	45 QUEENS FOLLY RD #600; QUEENS GRANT; PALMETTO DUNES

	Grid	<u>Date</u>	Case Number	Address
	5A01	11/30/20	20S266471	101 WOODHAVEN DR #C128; WOODHAVEN VILLAS
	5A01	11/30/20	20S266471	101 WOODHAVEN DR #C128; WOODHAVEN VILLAS
	5J01	12/6/20	20S270787	10 BLUEWATER MARINA DR #WPOOL; BLUEWATER RESORT AND M/
	5J20	12/29/20	20S287615	20 WILBORN RD; ISLAND RECREATION CENTER
	5X01	12/30/20	20S288196	63 WIDEWATER RD; SPANISH WELLS PLANTATION
Z240	Motor Vehicle Theft		14	
	5F01	10/1/20	20S223862	148 ISLAND DR #1; ISLAND BUSINESS PARK; U:19
	5104	10/4/20	20S225496	6 MARSHLAND RD; BILLY WOODS APPLIANCES
	5102	10/5/20	20S225937	29 OTTER HOLE RD #7; OTTER HOLE BUSINESS CENTER
	5H04	10/7/20	20S227539	25 PEMBROKE DR #WMART; WALMART
	5B07	10/24/20	20S240043	1 NEW ORLEANS RD #G;DOUGH BOYS
	5K02	10/27/20	20S241979	122 CLUB COURSE DR; SEA PINES
	5F08	10/30/20	20S244641	11 SOUTHWOOD PARK DR #26; HILTON HEAD GARDENS; U:46
	5F05	11/10/20	20S252239	96 MATHEWS DR #159; WOODLAKE VILLAS
	5B01	11/25/20	20S262669	72 DUNE LN
	5U01	12/1/20	20S266879	42 HONEY LOCUST CIR; HILTON HEAD PLANTATION
	5C01	12/11/20	20S274639	72 POINT COMFORT RD; ASHTON COVE
	5103	12/14/20	20S275880	32 WILLIAM DR
	5103	12/20/20	20S281192	50 MARSHLAND RD #6; BRIDGETOWN APARTMENTS
	5J01	12/30/20		234 CEASAR PL; ALLENWOOD

Grand Total Crimes Against Propety: 193

VEHICLE COLLISIONS

VEHICLE COLLISIONS	4TH QTR	4TH QTR	4TH QTR	4TH QTR
VEHICLE COLLISIONS	2017	2018	2019	2020
COLLISIONS WITHOUT INJURY	169	167	174	154
COLLISIONS WITH INJURY	41	38	35	36
HIT AND RUN WITHOUT INJURY	15	15	15	14
HIT AND RUN WITH INJURY	1	2	1	0
FATALITY <mark>(SCHP)</mark>	1	1	1	0
TOTAL	227	223	226	204



Note: These statistics are compiled using the Offense Code.

VEHICLE COLLISIONS ANALYSIS

	VEHICLE COLLISIONS	COLLISIONS	COLLISIONS	HIT & RUN	HIT & RUN	FATALITY
		WITHOUT INJURY	WITH INJURY	WITHOUT INJURY	WITH INJURY	
5Y	WILLIAM HILTON PARKWAY					
	ARROW ROAD	2	1	0	0	0
	BURKES BEACH ROAD	0	0	1	0	0
	CHAMBER OF COMMERCE DRIVE	1	0	0	0	0
	CHAMBERLIN DRIVE	2	2	0	0	0
	DARLING ROAD	1	0	0	0	0
	DILLON ROAD	3	0	0	0	0
	FOLLY FIELD ROAD	2	1	1	0	0
	GARDNER DRIVE	1	1	0	0	0
	GUM TREE ROAD	2	0	1	0	0
	HARBOUR PASSAGE	1	0	0	0	0
	JARVIS PARK ROAD	0	0	1	0	0
	JENKINS ROAD	3	0	0	0	0
	MARINA SIDE DRIVE	1	0	0	0	0
	MATHEWS DRIVE	6	0	0	0	0
	MUSEUM STREET	1	0	0	0	0
	OLD WILD HORSE ROAD	1	0	0	0	0
	PALMETTO PARKWAY	1	1	0	0	0
	PEMBROKE DRIVE	2	0	1	0	0
	QUEENS FOLLY ROAD	0	3	0	0	0
	QUEENS WAY	1	0	0	0	0
	SEA PINES CIRCLE	2	0	1	0	0
	SHELTER COVE LANE	3	0	0	0	0
	SHIPYARD DRIVE	2	0	0	0	0
	SOUTHWOOD PAEK DRIVE	0	1	0	0	0
	SPANISH WELLS ROAD	6	1	0	0	0
	UNION CEMETERY ROAD	1	0	0	0	0
	WEXFORD DRIVE	0	1	0	0	0
	WHOOPING CRANE WAY	0	0	1	0	0
	WILBORN ROAD	4	1	0	0	0
	WILD HORSE ROAD	1	1	0	0	0
	WILLIAM HILTON PARKWAY	2	0	0	0	0
	TOTAL	52	14	7	0	0

	VEHICLE COLLISIONS	COLLISIONS	COLLISIONS	HIT & RUN	HIT & RUN	FATALITY
	VEHICLE COLLISIONS	WITHOUT INJURY	WITH INJURY	WITHOUT INJURY	WITH INJURY	
5Z	POPE AVENUE/PALMETTO BAY ROAD					
	CORDILLO PARKWAY	1	0	0	0	0
	EXECUTIVE PARK ROAD	1	0	0	0	0
	LAGOON ROAD	1	0	0	0	0
	NEW ORLEANS ROAD	2	0	0	0	0
	PALMETTO BAY ROAD	1	0	0	0	0
	SOL BLATT JR PKWY	1	1	0	0	0
	TOTAL	7	1	0	0	0

	VEHICLE COLLISIONS	COLLISIONS	COLLISIONS	HIT & RUN	HIT & RUN	FATALITY
	VEHICLE COLLISIONS	WITHOUT INJURY	WITH INJURY	WITHOUT INJURY	WITH INJURY	
5A	SOUTH FOREST BEACH AREA					
	GREENWOOD DRIVE	0	0	1	0	0
	OFFICE PARK ROAD	1	0	0	0	0
	POPE AVENUE	0	1	0	0	0
	TOTAL	1	1	1	0	0

	VEHICLE COLLISIONS	COLLISIONS	COLLISIONS	HIT & RUN	HIT & RUN	FATALITY
	VEHICLE COLLISIONS	WITHOUT INJURY	WITH INJURY	WITHOUT INJURY	WITH INJURY	
5B	NORTH FOREST BEACH AREA					
	NEW ORLEANS ROAD	2	0	0	0	0
	NORTH FOREST BEACH DRIVE	1	0	0	0	0
	POPE AVENUE	1	1	0	0	0
	TOTAL	4	1	0	0	0

	VEHICLE COLLISIONS	COLLISIONS	COLLISIONS	HIT & RUN	HIT & RUN	FATALITY
	VEHICLE COLLISIONS	WITHOUT INJURY	WITH INJURY	WITHOUT INJURY	WITH INJURY	
5C	POINT COMFORT ROAD AREA					
	GREENWOOD DRIVE	1	0	0	0	0
	HELMSMAN WAY	0	0	1	0	0
	MARINA SIDE DRIVE	1	0	0	0	0
	PALMETTO BAY ROAD	5	0	1	0	0
	WILLIAM HILTON PARKWAY	5	0	0	0	0
	TOTAL	12	0	2	0	0

VEHICLE COLLISIONS		COLLISIONS	COLLISIONS	HIT & RUN	HIT & RUN	FATALITY
	VEHICLE COLLISIONS	WITHOUT INJURY	WITH INJURY	WITHOUT INJURY	WITH INJURY	
5D	SINGLETON/BRADLEY BEACH AREA					
	BRADLEY BEACH ROAD	1	0	0	0	0
	WILLIAM HILTON PARKWAY	1	0	0	0	0
	TOTAL	2	0	0	0	0

	VEHICLE COLLISIONS	COLLISIONS	COLLISIONS	HIT & RUN	HIT & RUN	FATALITY
	VEHICLE COLLISIONS	WITHOUT INJURY	WITH INJURY	WITHOUT INJURY	WITH INJURY	
5E	FOLLY FIELD AREA					
	FOLLY FIELD ROAD	0	1	0	0	0
	TOTAL	0	1	0	0	0

	VEHICLE COLLISIONS	COLLISIONS	COLLISIONS	HIT & RUN	HIT & RUN	FATALITY
	VEHICLE COLLISIONS	WITHOUT INJURY	WITH INJURY	WITHOUT INJURY	WITH INJURY	
5F	MATHEWS DRIVE AREA					
	MATHEWS DRIVE	2	1	0	0	0
	WILLIAM HILTON PARKWAY	2	0	0	0	0
	TOTAL	4	1	0	0	0

	VEHICLE COLLISIONS	COLLISIONS	COLLISIONS	HIT & RUN	HIT & RUN	FATALITY
	VEHICLE COLLISIONS	WITHOUT INJURY	WITH INJURY	WITHOUT INJURY	WITH INJURY	
5G	MATHEWS DRIVE/DILLON ROAD AREA					
	BEACH CITY ROAD	1	0	1	0	0
	CHERYLS BLUFF	1	0	0	0	0
	HOSPITAL CENTER BLVD	4	1	0	0	0
	HUNTER ROAD	1	0	0	0	0
	MATHEWS DRIVE	1	0	0	0	0
	MITCHELVILLE ROAD	1	0	0	0	0
	PLAZA DRIVE	1	0	0	0	0
	SUMMIT DRIVE	1	1	0	0	0
	UNION CEMETERY ROAD	1	0	0	0	0
	WILLIAM HILTON PARKWAY	2	0	0	0	0
	TOTAL	14	2	1	0	0

	VEHICLE COLLISIONS	COLLISIONS	COLLISIONS	HIT & RUN	HIT & RUN	FATALITY
	VEHICLE COLLISIONS	WITHOUT INJURY	WITH INJURY	WITHOUT INJURY	WITH INJURY	
5H	FESTIVAL CENTER AREA					
	INDIGO RUN DRIVE	0	1	0	0	0
	LAFAYETTE PLACE	0	1	0	0	0
	PEMBROKE DRIVE	3	1	0	0	0
	TOTAL	3	3	0	0	0

VEHICLE COLLISIONS	COLLISIONS	COLLISIONS	HIT & RUN	HIT & RUN	FATALITY
VEHICLE COLLISIONS	WITHOUT INJURY	WITH INJURY	WITHOUT INJURY	WITH INJURY	
5I SPANISH WELLS RD/MARSHLAND RD					
JONESVILLE ROAD	1	0	0	0	0
LEG O MUTTON ROAD	3	1	0	0	0
MARSHLAND ROAD	2	0	0	0	0
MUDDY CREEK ROAD	1	0	0	0	0
NATURES WAY	1	1	0	0	0
OTTER HOLE ROAD	1	0	0	0	0
RIVER CLUB DRIVE	0	1	0	0	0
SIMMONS ROAD	1	0	0	0	0
SPANISH WELLS ROAD	1	1	0	0	0
WILLIAM HILTON PARKWAY	1	0	0	0	0
TOTAL	12	4	0	0	0

	VEHICLE COLLISIONS	COLLISIONS	COLLISIONS	HIT & RUN	HIT & RUN	FATALITY	
	VEHICLE COLLISIONS	WITHOUT INJURY	WITH INJURY	WITHOUT INJURY	WITH INJURY		
5J	SQUIRE POPE ROAD AREA						
	CENTRAL AVENUE	1	0	0	0	0	
	HUDSON ROAD	1	0	1	0	0	
	MAIN STREET	3	0	0	0	0	
	MARSH POINT DRIVE	1	0	0	0	0	
	MURRAY AVENUE	0	1	0	0	0	
	MUSEUM STREET	1	0	0	0	0	
	SCHOOL ROAD	1	0	0	0	0	
	SHAMROCK CIRCLE	1	0	0	0	0	
	SQUIRE POPE ROAD	2	0	1	0	0	
	WILBORN ROAD	2	0	0	0	0	
	WILLIAM HILTON PARKWAY	3	1	0	0	0	
	TOTAL	16	2	2	0	0	

	VEHICLE COLLISIONS	COLLISIONS	COLLISIONS	HIT & RUN	HIT & RUN	FATALITY
	VEHICLE COLLISIONS	WITHOUT INJURY	WITH INJURY	WITHOUT INJURY	WITH INJURY	
5K	SEA PINES AREA					
	CLUB COURSE DRIVE	1	0	0	0	0
	GREENWOOD DRIVE	3	1	0	0	0
	LIGHTHOUSE ROAD	1	0	0	0	0
	NORTH SEA PINES DRIVE	2	0	0	0	0
	TOTAL	7	1	0	0	0

	VEHICLE COLLISIONS	COLLISIONS	COLLISIONS	HIT & RUN	HIT & RUN	FATALITY	
	VEHICLE COLLISIONS	WITHOUT INJURY	WITH INJURY	WITHOUT INJURY	WITH INJURY		
5M	WEXFORD PLANTATION AREA						l
	COVENTRY LANE	0	1	0	0	0	
	TOTAL	0	1	0	0	0	

	VEHICLE COLLISIONS	COLLISIONS	COLLISIONS	HIT & RUN	HIT & RUN	FATALITY
	VEHICLE COLLISIONS	WITHOUT INJURY	WITH INJURY	WITHOUT INJURY	WITH INJURY	
5N	PORT ROYAL AREA					
	GRASSLAWN AVENUE	1	0	0	0	0
	WILLIAM HILTON PARKWAY	1	0	0	0	0
	TOTAL	2	0	0	0	0

	VEHICLE COLLISIONS	COLLISIONS	COLLISIONS	HIT & RUN	HIT & RUN	FATALITY	
	VEHICLE COLLISIONS	WITHOUT INJURY	WITH INJURY	WITHOUT INJURY	WITH INJURY		
5Q	PALMETTO DUNES/SHELTER COVE						
	CARNOUSTIE ROAD	0	1	0	0	0	
	FULL SWEEP	1	0	0	0	0	
	MOORING BUOY	1	0	0	0	0	
	OCEAN LANE	1	0	0	0	0	
	QUEENS FOLLY ROAD	0	1	0	0	0	
	QUEENS WAY	3	0	0	0	0	
	SAINT GEORGE ROAD	1	0	0	0	0	
	SHELTER COVE LANE	4	1	0	0	0	
	TRENT JONES LANE	1	0	0	0	0	
	TOTAL	12	3	0	0	0	15
	VEHICLE COLLISIONS	COLLISIONS	COLLISIONS	HIT & RUN	HIT & RUN	FATALITY	
	VEHICLE COLLISIONS	WITHOUT INJURY	WITH INJURY	WITHOUT INJURY	WITH INJURY		1
5R	PALMETTO HALL AREA						
	BEACH CITY ROAD	1	0	0	0	0	
	TOTAL	1	0	0	0	0	1

	VEHICLE COLLISIONS	COLLISIONS	COLLISIONS	HIT & RUN	HIT & RUN	FATALITY
	VEHICLE COLLISIONS	WITHOUT INJURY	WITH INJURY	WITHOUT INJURY	WITH INJURY	
5U	HILTON HEAD PLANTATION AREA					
	DOLPHIN HEAD DRIVE	0	1	0	0	0
	HIGH BLUFF ROAD	1	0	0	0	0
	MYRTLE BANK ROAD	1	0	0	0	0
	WHOOPING CRANE WAY	1	0	0	0	0
	SEABROOK DRIVE	2	0	0	0	0
	TOTAL	5	1	0	0	0

	VEHICLE COLLISIONS	COLLISIONS	COLLISIONS	HIT & RUN	HIT & RUN	FATALITY	
VEHICLE COLLISIONS		WITHOUT INJURY	WITH INJURY	WITHOUT INJURY	WITH INJURY		
5X	SPANISH WELLS PLANTATION AREA						
	BRAMS POINT ROAD	0	0	1	0	0	
	TOTAL	0	0	1	0	0	

BICYCLE INVOLVED

1 - CORDILLO PARKWAY/POPE AVENUE

		TIC	KETS		
	TIC	KETS	WAR	NINGS	
	2019	2020	2019	2020	
JANUARY	212	385	98	415	
FEBRUARY	307	250	298	307	
MARCH	332	216	382	261	
APRIL	323	137	224	158	
MAY	228	310	225	353	
JUNE	306	231	316	144	
JULY	209	188	247	167	
AUGUST	260	203	260	149	
SEPTEMBER	258	210	229	130	
OCTOBER	255	263	329	204	
NOVEMBER	283	188	324	83	
DECEMBER	277	173	276	93	
TOTAL	3250	2754	3208	2464	
TOTAL 2019	3250		3208		
TOTAL 2020	2754		2464		

MARINE PATROL

	1ST QTR	2ND QTR	3RD QTR	4TH QTR	TOTAL
REPORTS	0	0	0	0	0
UTTS	0	1	0	0	1
WARNINGS	1	0	0	0	1
ARRESTS	0	0	0	0	0
BOATER ASSISTS	0	0	0	0	0
BOAT STOPS	0	1	0	0	1
DROP SITE CHECKS	0	0	0	0	0
	0	0	<u> </u>	0	Ŭ
BOAT LANDING CHECK	8	10	3	5	26
FISHING PIER CHECK	0	0	0	0	0
MARINA PATROL	3	8	0	0	11
ASSIST OTHER AGENCY	0	0	0	0	0
OPEN LAND TRUST CHECKS	0	0	0	1	1
LITTER INVESTIGATION	0	0	0	1	1
EMERGENCY CALLOUTS	0	0	0	0	0
	U	U	0	0	U

	VOLUNTEE	RHOURS	
	RESERVE DEPUTY	VOLUNTEER	
JANUARY	22	260	
FEBRUARY	20	243	
MARCH	22	136	
APRIL	20	0	
MAY	20	0	
JUNE	20	0	
JULY	20	0	
AUGUST	20	0	
SEPTEMBER	20	0	
OCTOBER	30	0	
NOVEMBER	12	0	
DECEMBER	20	0	
TOTAL	246	639	

HILTON HEAD DRUG VIOLATIONS 2019-2020

	2019				2020					
	1ST	2ND	3RD	4TH	TOTAL	1ST	2ND	3RD	4TH	TOTAL
AREAS					-			-		
A-SOUTH FOREST BEACH	10	8	9	3	30	9	6	4	4	23
B-NORTH FOREST BEACH	6	4	1	2	13	3	2	1	2	8
C-POINT COMFORT	6	5	4	0	15	1	13	3	4	21
D-SINGLETON/BRADLEY BEACH	1	4	0	0	5	0	0	1	0	1
E-FOLLY FIELD	0	0	0	3	3	0	1	1	0	2
F-MATHEWS DRIVE	5	1	5	1	12	0	1	5	1	7
G-MATHEWS DRIVE/DILLON ROAD	13	3	4	2	22	4	7	0	3	14
H-INDIGO RUN/FESTIVAL/WALMART	1	0	1	1	3	2	5	0	2	9
I-SPANISH WELLS/MARSHLAND	5	7	8	4	24	11	11	4	4	30
J-SQUIRE POPE	6	4	5	2	17	10	9	2	5	26
K-SEA PINES	0	0	0	0	0	0	2	0	0	2
L-SHIPYARD PLANTATION	0	0	0	0	0	0	0	0	0	0
M-WEXFORD PLANTATION	0	0	0	0	0	0	0	0	0	0
N-PORT ROYAL	0	0	0	0	0	0	0	0	0	0
P-LONG COVE PLANTATION	0	0	0	0	0	0	1	1	0	2
Q-PALMETTO DUNES	1	1	0	0	2	0	0	1	0	1
R-PALMETTO HALL	0	0	0	0	0	0	0	0	0	0
U-HILTON HEAD PLANTATION	0	1	1	0	2	1	1	0	0	2
X-SPANISH WELLS PLANTATION	0	0	0	0	0	0	0	0	0	0
Y-WILLIAM HILTON PARKWAY (US 278)	19	17	8	4	48	10	7	9	18	44
Z-CROSS ISLAND/POPE AVE/PALMETTO BAY	14	3	6	3	26	10	16	1	5	32
TOTALS	87	58	52	25	222	61	82	33	48	224
			-	-			-	-	-	
POSSESSION OF CRACK	2	0	3	1	6	0	3	1	1	5
POSSESSION OF COCAINE	2	1	2	4	9	8	5	2	2	17
POSSESSION OF MARIJUANA (SIMPLE)	61	23	30	17	131	36	51	19	29	135
POSSESSION OF ECSTASY/MDMA	0	0	0	0	0	0	0	0	0	0
POSSESSION OF HEROIN	1	0	0	0	1	0	0	0	0	0
POSSESSION OF METH	2	0	1	0	3	2	6	2	0	10
PWTID CRACK	0	1	0	0	1	0	0	0	1	1
PWITD COCAINE	1	1	2	1	5	2	4	1	1	8
PWITD MARIJUANA	5	0	1	0	6	1	4	0	1	6
PWITD ECSTASY/MDMA	0	0	0	0	0	0	0	0	0	0
PWITD HEROIN	1	0	1	0	2	1	0	0	0	1
	0	0	0	0	0	0	0	0	0	0
SALE/DISTRIBUTION CRACK	1	0	0	0	1	0	0	0	0	0
	4	0	0	0	4	0	0	0	0	0
	0	0	0	0	0	3	0	0	0	3
	0	0	0	0	0	0	0	0	0	0
	1	0	0	0	1	0	0	0	1	1
	0	1	0	1	2	0	1	2	1	4
	0	0	0	0	0	0	0	0	0	0
	1	0	0	0	1	0	0	0	1	1
TRAFFICKING MARIJUANA	0	0	0	0	0	0	0	0	1	1
MANUFACTURING MARIJUANA	0	0	0	0	0	0	0	0	0	0
	0	0	0	0	0	0	0	0	0	0
	0	0	0	0	0	0	0	0	0	0
TRAFFICKING METH	0	0	0	0	0	0	1	0	2	3
PRESCRIPTION DRUG VIOLATIONS	2	0	3	1	6	8	7	5	7	27
OTHER DRUG OFFENSES	3	31	9	0	43	0	0	1	0	1
	07	EO	EO	25	222	64	00	22	40	224
TOTAL OFFENSES	87	58	52	25	222	61	82	33	48	224

CALLS FOR SERVICE

	1ST QTR	2ND QTR	3RD QTR	4TH QTR	TOTAL
CFS 2019	23,003	24,613	23,778	22,322	93,716
CFS 2020	24,262	24,599	21,321	21,353	91,535
REPORTS 2019	1,001	1,166	1,144	963	4,274
REPORTS 2020	1,008	979	1,184	1,140	4,311
ARRESTS 2019	151	166	160	114	591
ARRESTS 2020	147	164	109	133	553
TR-309 2019	179	279	210	176	844
TR-309 2020	117	174	231	154	676
DOOR HANGERS 2019	316	546	180	120	1,162
DOOR HANGERS 2020	96	107	92	113	408

SEU CALLS FOR SERVICE

	1ST QTR	2ND QTR	3RD QTR	4TH QTR	TOTAL
CFS 2019	896	3,542	1,704	405	6,547
CFS 2020	3,247	3,072	1,730	2,277	10,326
REPORTS 2019	29	70	37	11	147
REPORTS 2020	47	54	44	23	168
ARRESTS 2019	9	24	13	1	47
ARRESTS 2020	14	20	6	6	46
WARRANTS 2019	5	20	11	0	36
WARRANTS 2020	9	4	1	1	15

CFS - Calls for Service. Any call initiated by the officer (proactive or extra patrol) or the dispatch center.

Reports - Any incident documented by the officer and assigned a case number.

Arrests - Courtesy Summons or physical arrest made by an officer.

TR-309 - Traffic collision form for a collision not investigated by BCSO. Not assigned a case number.

Door Hangers - Hang tags left by an officer for activated alarms, unsecured property etc.

TOWN ORDINANCES

	1ST QTR	2ND QTR	3RD QTR	4TH QTR	TOTAL
FLEEING TO EVADE TICKET	2	2	1	2	7
FLEEING TO EVADE WARNING	0	0	0	0	0
ALCOHOL ON BEACH TICKET	0	0	0	0	0
ALCOHOL ON BEACH WARNING	1	36	24	0	61
ALCOHOL IN PUBLIC TICKET	0	0	2	0	2
ALCOHOL IN PUBLIC WARNING	1	58	23	0	82
BOAT: NEGLIGENT TICKET	0	1	0	0	1
BOAT: NEGLIGENT WARNING	0	0	0	0	0
FUGITIVE/JUSTICE TICKET	1	0	3	0	4
FUGITIVE/JUSTICE WARNING	0	0	0	0	0
DISCH. FIREARM IN TOWN TICKET	0	1	0	0	1
DISCH. FIREARM IN TOWN WARNIN	0	0	0	0	0
DIST. THE PEACE TICKET	0	0	0	1	1
DIST. THE PEACE WARNING	0	0	0	0	0

TOWN OF HILTON HEAD ISLAND

Community Development Department



TO:Community Services & Public Safety CommitteeFROM:Jennifer Ray, ASLA, Interim Community Development DirectorCC:Shawn Colin, AICP, Interim Deputy Town ManagerDATE:February 11, 2021SUBJECT:Cross Island Parkway Toll Conversion

Recommendation: Staff recommends the Community Services & Public Safety Committee consider inclusion of modifications to the Cross Island Parkway in the scope of work to be prepared by the South Carolina Department of Transportation (SCDOT) as shown on Exhibit A and recommend Town Council execute a resolution authorizing the construction and improvements to the Cross Island Parkway (Exhibit B).

Summary: Approval of a resolution by Town Council will authorize the construction and improvements to the Cross Island Parkway by SCDOT. This construction will allow opportunities to reduce the amount of pavement, to add landscaped medians, and to modify the existing pathway segment adjacent to the toll plaza.

Background: The SCDOT will discontinue the collection of tolls on Hilton Head Island's Cross Island Parkway in June 2021. In conjunction with the conversion to a non-tolled roadway, SCDOT will be altering the existing roadway configuration including the removal of the existing toll plaza. SCDOT will be responsible for the majority of the design and construction, however, they have allowed the Town to give input into the treatment of the resulting roadway profile. Recommendations include removal of additional pavement around the existing toll plaza to reduce traffic to two-lanes in each direction; the extension of a $\pm/-40$ wide landscape median as close to the bridge as possible; continuation of a wide shoulder to accommodate disabled vehicles; and modification of the pathway connection to Marshland Road.

Attachments: Exhibit A – Cross Island Toll Plaza Replacement Concept Exhibit B – Municipal State Highway Project Agreement

GENERAL NOTE: ADDITIONAL SIGNAGE OR PAVEMENT MARKINGS TO BE ADDED TO IMPROVE BOTH VEHICULAR AND PEDESTRIAN / BIKE TRAFFIC CONTROL.

ALL EXIT AND ON RAMPS SHALL INCLUDE PAVED SHOULDERS WIDE ENOUGH TO ACCOMMODATE DISABLED VEHICLES.

EXISITING PAVEMENTS IN THIS AREA TO BE REMOVED.

FF Elisting Path

40'+ LANDSCAPED MEDIAN TO EXTEND AS CLOSE AS POSSIBLE TO BRIDGE.

Access Driv

PSD Facility

NEW PATH ALIGNMENT TO ELIMINATE EXISITING 'DOG LEG' AND MAINTAIN ACCESSIBLE GRADE TRANSITION FROM THE CROSS ISLAND TO MARSHLAND ROAD.

PATH TO BE WIDENED TO 10'

EXHIBIT A - CROSS ISLAND TOLL PLAZA REPLACEMENT CONCEPT Town of Hilton Head Island, SC

February 11, 2021

PAVED SHOULDER WIDE ENOUGH TO ACCOMMODATE DISABLED VEHICLE.

EXISTING BUILDING TO BE REPURPOSED FO TOWN OF HILTON HEAD USE.

EXISTING PARKING LOT TO REMAIN

MUNICIPAL STATE HIGHWAY PROJECT AGREEMENT

)

STATE OF SOUTH CAROLINA

RESOLUTION

COUNTY OF BEAUFORT

Road/RouteUS 278ProjectCross Island Parkway Toll ConversionPINP040119

WHEREAS, the South Carolina Department of Transportation ("SCDOT") proposes to construct, reconstruct, alter, or improve the certain segments of the highway(s) in the State Highway System referenced above which are located within the corporate limits of <u>Town of Hilton Head</u> (hereinafter, "the Town"); and

WHEREAS, the Town wishes to authorize the construction and improvements of the aforesaid highway(s) in accordance with the scope of work prepared by SCDOT ("the scope of work");

NOW THEREFORE, BE IT RESOLVED that, pursuant to S.C. Code §57-5-820 (1976, as amended), the Town does hereby consent to the construction or improvements of the aforesaid highway(s) within its corporate limits in accordance with the scope of work.

BE IT FURTHER RESOLVED, that the foregoing consent represents the sole approval necessary from the Town for SCDOT to complete the project and constitutes a waiver of any and all other requirements with regard to construction within the Town's limits. The foregoing waiver and consent shall extend to the benefit of utility companies engaged in relocating utility lines on account of the project. Further, the Town shall exempt all existing and new right-of-way and all other properties purchased in connection with right-of-way for the highway(s) from any general or special assessment against real property for municipal services.

BE IT FURTHER RESOLVED, that the Town will assist SCDOT in causing all water, sewer and gas pipes, manholes, or fire hydrants, and all power or telephone lines or poles located within the existing right-of-way to be relocated under the plans, provided to the Town after approval by SCDOT, at the utility company's expense. To the extent that Town-owned utilities are to be relocated in accordance with the project plans, those utility pipes, lines, or hydrants may be replaced upon the new highway right-of-way at such locations as may be approved by SCDOT's project manager. The Town agrees to indemnify and hold harmless SCDOT to the fullest extent allowed by law against any and all claims or actions brought against it arising out of the placing, maintenance, or removal of any utilities by the Town or its contractors. Future utility installations by the Town within the limits of the new right-of-way after project completion shall be pursuant to a standard utility encroachment permit obtained in the normal course and issued pursuant to SCDOT's "A Policy for Accommodating Utilities on Highway Rights-of-Way", August 2005, as revised.

BE IT FURTHER RESOLVED, that the Town hereby signifies its intention to faithfully observe the provisions of Chapter 5, Title 56, Code of Laws of South Carolina, 1976, and all amendments thereto relating to the regulation of traffic on the street, or streets, to be constructed, reconstructed, altered or improved as hereinabove identified and further agrees to refrain from placing or maintaining any traffic control devices upon any section of said street, or streets, without having first obtained written approval of the South Carolina Department of Transportation as required in S.C. Code §56-5-930 (1976, as amended), nor enacting any traffic regulation ordinances inconsistent therewith.

IN WITNESS WHEREOF, This Resolution is adopted and made a part of the Municipal records this ______ day of ______, 20_, and the original of this Resolution will be filed with the South Carolina Department of Transportation at Columbia.

Dated:

_____, South Carolina

Municipality

ATTEST:

By: ______ Mayor

Clerk