CARLAND SERVING AND CARD AND C

Town of Hilton Head Island

Design Review Board Special Meeting Friday, June 26, 2020 – 9:00 a.m.

AGENDA

This meeting is being conducted virtually in accordance with Town Council Emergency Ordinance 2020-11. The meeting can be viewed on the Town's Public Meeting Facebook page (https://www.facebook.com/townofhiltonheadislandmeetings/) and the Town's website (https://www.hiltonheadislandsc.gov/).

- 1. Call to Order
- 2. FOIA Compliance Public notification of this meeting has been published, posted, and distributed in compliance with the South Carolina Freedom of Information Act and the requirements of the Town of Hilton Head Island.
- 3. Roll Call
- 4. Approval of Agenda
- 5. Presentation of Crystal Award to outgoing DRB Chairman Dale Strecker and Mr. Brian Witmer
- 6. Approval of Minutes
 - a. Special Meeting of May 27, 2020
 - **b.** Special Meeting of May 29, 2020
- 7. Citizen Comments
- 8. Unfinished Business
- 9. New Business
 - a. Alteration/Addition
 - i. Jane Bistro, DRB-001199-2020
 - ii. Circle K Lagoon Road, DRB-001210-2020
 - **b.** Sign
 - i. Goodwill, DRB-001196-2020
 - c. New Development Final
 - i. Cordillo Tennis Courts Phase 2, DRB-001209-2020

10. Board Business

a. Election of Officers for July 1, 2020 – June 30, 2021 term

11. Adjournment

Public comments concerning agenda items can be submitted electronically via the Town's Virtual Town Hall public comment portal (https://hiltonheadislandsc.gov/opentownhall/). The portal will close at **Noon** the day prior to the scheduled meeting. Citizens may also call (843) 341-4684 to sign up for public comment participation during the meeting by phone. The public comment period will close at **Noon** the day prior to the scheduled meeting. All comments will be provided to the Board for review and made part of the official record.

Please note that a quorum of Town Council may result if four (4) or more of their members attend this meeting.



Town of Hilton Head Island

Design Review Board Special Meeting

Wednesday, May 27, 2020 at 9:00 a.m.

MEETING MINUTES

Present from the Board: Chairman Dale Strecker, Vice Chairman Michael Gentemann, Cathy Foss, David McAllister, John Moleski, Debbie Remke, Brian Witmer

Absent from the Board: None

Present from Town Staff: Chris Darnell, Urban Designer; Nicole Dixon, Development Review Administrator; Teri Lewis, Deputy Director of Community Development; Eileen Wilson, Senior Administrative Assistant; Teresa Haley, Senior Administrative Assistant

1. Call to Order

Chairman Strecker called the meeting to order at 9:00 a.m.

- 2. FOIA Compliance Public notification of this meeting has been published, posted, and mailed in compliance with the South Carolina Freedom of Information Act and the Town of Hilton Head Island requirements.
- 3. Roll Call See as noted above.

4. Approval of Agenda

Chairman Strecker asked for a motion to approve the agenda. Vice Chairman Gentemann moved to approve as submitted. Mr. McAllister seconded. By way of roll call, the motion was approved by a vote of 7-0-0.

5. Approval of Minutes – Meeting of March 10, 2020

Chairman Strecker asked for a motion to approve the minutes of March 10, 2020 meeting. Vice Chairman Gentemann moved to approve as submitted. Mr. McAllister seconded. By way of roll call, the motion was approved by a vote of 7-0-0.

6. Citizen Comments

Public comments concerning agenda items could be submitted electronically via the Town's Virtual Town Hall portal. Citizens could comment on agenda items by phone during the meeting, by signing up with the Board Secretary. The public comment period closed at Noon yesterday. There were no requests from citizens to participate by phone. All citizens' comments were provided to the Board members for review and made a part of the record.

7. Unfinished Business

- **a.** Alteration/Addition
 - i. The Oaks Villas, DRB-000413-2020

Mr. Darnell presented the project as provided in the Board's agenda package. Staff recommends approval as submitted.

Chairman Strecker asked if the applicant would like to add to Staff's narrative. The applicant had no additional comments to Staff's narrative. The Board asked brief questions of the applicant. Following the discussion, Chairman Strecker asked for a motion.

Vice Chairman Gentemann made a motion to approve DRB-000413-2020 with the following conditions:

- 1. All existing tabby stucco surfaces shall be power washed.
- 2. The painting shall be completed in one phase.

Mr. McAllister seconded. By way of roll call, the motion passed with a vote of 7-0-0.

8. New Business

a. Alteration/Addition

i. Executive Center, DRB-000224-2020

Mr. Darnell presented the project as provided in the Board's agenda package. Mr. Darnell noted the applicant provided a revised color scheme. Based on the new color scheme, Staff recommends approval with the condition that a plan is submitted illustrating the different main building colors or unit schedule with the main building color for that unit specified.

Chairman Strecker asked if the applicant would like to add to Staff's narrative. The applicant presented brief remarks regarding the project. The Board agreed with the Staff condition for approval and further clarified the colors and their locations. Following the discussion, Chairman Strecker asked for a motion.

Vice Chairman Gentemann made a motion to approve DRB-000224-2020 with the following conditions:

- 1. The approved color scheme shall be:
 - a. The gazebo, soffit, and trim are SW 7043 Worldly Gray.
 - b. The three rotating building colors are SW 7045 Intellectual Gray, SW 7047 Porpoise, and SW 7059 Unusual Gray.
 - c. The windows and railings are SW 7069 Iron Ore.
 - d. The downspouts are painted to match the building body color.
- 2. Submit a visual schedule and a site plan indicating the color scheme to Staff for review and approval.

Mr. McAllister seconded. By way of roll call, the motion passed with a vote of 7-0-0.

ii. Charlie's Restaurant, DRB-000434-2020

Mr. Darnell presented the project as provided in the Board's agenda package. Staff recommends approval as submitted.

Chairman Strecker asked if the applicant would like to add to Staff's narrative. The applicant had no additional comments to Staff's narrative. The Board asked brief questions of the applicant for further clarification. Following the discussion, Chairman Strecker asked for a motion.

Vice Chairman Gentemann made a motion to approve DRB-000434-2020 with the following condition:

1. The brick shall be Old Carolina Georgetowne and continue down both skirt sides of the stairs.

Mr. McAllister seconded. By way of roll call, the motion passed with a vote of 7-0-0.

iii. Darling Eye Center, DRB-000773-2020

Mr. Darnell presented the project as provided in the Board's agenda package. Staff recommends approval with the following condition:

1. The roof color shall be Preweathered Galvalume by McElroy Metal.

Chairman Strecker asked if the applicant would like to add to Staff's narrative. The applicant had no comments to add to Staff's narrative. The Board agreed with the Staff condition and made brief comments on the application. Following the discussion, Chairman Strecker asked for a motion.

Vice Chairman Gentemann made a motion to approve DRB-000773-2020 with the following condition:

1. The standing seam metal roof shall be Preweathered Galvalume by McElroy Metal.

Mr. McAllister seconded. By way of roll call, the motion passed with a vote of 7-0-0.

iv. Scott's Fish Market, DRB-000784-2020

During review for a Certificate of Compliance, Staff discovered inconsistencies with the DRB approvals from October and December of 2019. The applicant is seeking approval from the DRB of those changes made to the structure without DRB approval. Staff recommends approval with the following conditions:

- 1. All lighting fixtures not approved by the DRB shall be removed.
- 2. All fans shall be replaced to meet DRB approved specifications.
- 3. Box fans are approved as installed.
- 4. Add a Bermuda shutter to the bar window. Submit color to Staff for review and approval.
- 5. Electrical conduits and sprinkler lines shall be concealed. Submit concept to conceal conduits and lines to Staff and one DRB member for review and approval.

Chairman Strecker asked if the applicant would like to add to Staff's narrative. The applicant presented statements regarding the project and answered questions from the Board.

The Board expressed concern that their previous decisions on the project were disregarded and rescinding them would create a bad precedent. The DRB Notice of Action was issued to the applicant and spoke directly to many of the issues brought forward. Most of the changes proposed after the fact are not in keeping with the Design Guide and therefore not approvable. The Board discussed the application at length with the applicant and how to remedy the violations. Following the discussion, Chairman Strecker asked for a motion.

Vice Chairman Gentemann made a motion to approve DRB-000784-2020 with the following conditions:

1. All lighting fixtures not approved by the DRB shall be removed.

- 2. All fans shall be replaced to meet the DRB approved specifications in October 2019 and December 2019.
- 3. Box fans are approved as installed.
- 4. The window at the bar that was added without DRB approval shall be replaced with a window sized to match the originally approved shutters and match the head height of the adjacent roll up door.
- 5. Electrical conduits and sprinkler lines shall be concealed. Submit a concept to conceal conduits and lines to Staff and one DRB member for review and approval.

Mr. McAllister seconded. By way of roll call, the motion passed with a vote of 7-0-0.

v. Sunset Pavilion at Skull Creek Boathouse, DRB-000959-2020

In anticipation of a Certificate of Compliance review, the applicant is requesting approval of changes made during construction of the Sunset Pavilion that were note approved by the DRB at Final. Staff recommends approval with the following conditions:

- 1. The elimination of the skylight and pole sconces are approved as installed.
- 2. Poles, trusses, and louvers shall be finished per the DRB approved plans.
- 3. The gutter and rain chain, the privacy wall adjacent to the restroom, the mounted TVs, and the arm mounted fans are approved as installed.
- 4. Applicant shall make suggestions to change, rework and/or otherwise obscure the galvalume conduit and sprinkler system for review by Staff and one DRB member.
- 5. Storage furniture shall be finished to match the structure.
- 6. Eliminate the chandeliers or reduce the light lumens on them to meet LMO requirements.

Chairman Strecker asked if the applicant would like to add to Staff's narrative. The applicant presented statements regarding the project and answered questions from the Board.

The Board expressed concern that their previous decisions on the project were not followed and rescinding them would create a bad precedent. The DRB Notice of Action was issued to the applicant and spoke directly to some of the issues brought forward. The Board discussed the application at length with the applicant and how to remedy the violations. Following the discussion, Chairman Strecker asked for a motion.

Vice Chairman Gentemann made a motion to approve DRB-000959-2020 with the following conditions:

- 1. The skylight was not installed as originally approved by DRB. The resulting bump out was not approved. Choose one of the two following options to correct this:
 - Option 1: Install the skylight as originally approved by the DRB.
 - Option 2: Remove the bump out and finish the roof as uninterrupted metal panel.
- 2. Poles, trusses, and louvers shall be finished per DRB approved plans.
- 3. The privacy wall, TVs, and arm mounted fans are approved as installed. The originally approved ceiling fans are not being required by DRB. If the originally approved fans are desired, then the owner shall submit a cut sheet for review and approval by Staff and one DRB member.
- 4. Paint the adjacent conduit at the trusses and the poles to match the adjacent color. Rerouting conduit is not required.
- 5. Storage furniture shall be finished to match the structure.
- 6. The chandeliers were not approved and shall be removed. The original DRB approved lighting design shall be implemented.

- 7. The temporary bar does not fit the pavilion. Submit plans for review and approval by Staff and one DRB member. The temporary bar shall match the approved design and finishes of the approved structure.
- 8. The rain chain shall be finished and buried in a dry well. Landscaping is required to surround it.
- 9. The chimney does not appear to be per the originally approved plans. Submit a close-up photograph of the chimney for further review and approval by Staff and one DRB member.

Mr. McAllister seconded. By way of roll call, the motion passed with a vote of 7-0-0.

b. New Development – Conceptual

i. Parker's, DRB-000610-2020

(Mr. Witmer recused himself from review of DRB-000610-2020 due to a professional conflict of interest. A Conflict of Interest form was completed, signed, and made a part of the record.)

Mr. Darnell presented the project as provided in the Board's agenda package. Staff recommends approval with the following conditions: Staff comments as described in the Design Team/DRB Comment Sheet shall be included in the NOA and adequately addressed by the applicant in the Final application.

Chairman Strecker asked if the applicant would like to add to Staff's narrative. The applicant presented statements regarding the project and answered questions from the Board. The Board discussed the application at length with the applicant.

Following the discussion, Vice Chairman Gentemann made a motion to approve DRB-000610-2020 with the following conditions:

- 1. The conditions described in the Design Team/DRB Comment Sheet shall be adequately addressed in the Final application.
- 2. Bollards and bike racks shall match those approved for Sea Turtle Marketplace.
- 3. Overstory trees shall be planted at the ends of the head in parking on the Mathews Drive side.
- 4. Landscaping shall be provided between the building and the sidewalk at the Mathews Drive side. DRB prefers 2' area of greenspace and plantings. Staff will review an alternate of lattice and ivy.
- 5. Relocate unappealing items, such as the tire pump station, roof ladders, transformers, to an inconspicuous place. These items shall be screened at their new locations with a structure and landscaping.
- 6. Increase the landscape buffer along the William Hilton Parkway side.
- 7. Provide more Evergreen species on the backside of the building.
- 8. Wheel stops are required per Town code.

Mr. McAllister seconded. By way of roll call, the motion passed with a vote of 6-0-0.

9. Adjournment

The meeting was adjourned at 12:45 p.m.

Submitted by: Teresa Haley, Secretary

Approved: [DATE]



Town of Hilton Head Island

Design Review Board Special Meeting

Friday, May 29, 2020 at 9:00 a.m.

MEETING MINUTES

Present from the Board: Chairman Dale Strecker, Vice Chairman Michael Gentemann, Cathy Foss, David McAllister, John Moleski, Debbie Remke, Brian Witmer

Absent from the Board: None

Present from Town Staff: Chris Darnell, Urban Designer; Nicole Dixon, Development Review Administrator; Teri Lewis, Deputy Director of Community Development; Eileen Wilson, Senior Administrative Assistant; Teresa Haley, Senior Administrative Assistant

1. Call to Order

Chairman Strecker called the meeting to order at 9:12 a.m.

- 2. FOIA Compliance Public notification of this meeting has been published, posted, and mailed in compliance with the South Carolina Freedom of Information Act and the Town of Hilton Head Island requirements.
- 3. Roll Call See as noted above.

4. Approval of Agenda

Mr. Darnell noted that DRB-000876-2020 Fern lams Restaurant was withdrawn from the agenda prior to the meeting. Chairman Strecker asked for a motion to approve the agenda as amended. Mr. Witmer moved to approve the agenda as amended. Vice Chairman Gentemann seconded. By way of roll call, the motion was approved by a vote of 7-0-0.

5. Citizen Comments

Public comments concerning agenda items could be submitted electronically via the Town's Virtual Town Hall portal. Citizens could comment on agenda items by phone during the meeting, by signing up with the Board Secretary. The public comment period closed at Noon yesterday. There were no requests from citizens to participate by phone. All citizens' comments were provided to the Board members for review and made a part of the record.

6. New Business

- a. New Development Final
 - i. Harris Teeter Fuel Station, DRB-000812-2020

Mr. Darnell presented the project as provided in the Board's agenda package. Staff recommends approval provided the applicant addresses the questions regarding the material of the exterior vending covers described in the Design Team/DRB Comment Sheet.

Chairman Strecker asked if the applicant would like to add to Staff's narrative. The applicant presented statements regarding the project and answered questions from the Board. The Board discussed the application at length with the applicant. Following the discussion, Chairman Strecker asked for a motion.

Vice Chairman Gentemann made a motion to approve DRB-000812-2020 with the following conditions:

- 1. The Phoenix Brick Enclosure located in front of the kiosk under the canopy shall match the other two vending enclosures in materials and finishes. Provide a detail of this enclosure for review and approval by Staff and one DRB member.
- 2. The applicant confirmed that the light poles will match the light poles in the Harris Teeter parking lot.
- 3. The U-shaped bollards are approved as submitted.
- 4. The flashing at the top of the dumpster shall match the green color of the roof material.
- 5. Provide a detail of the HVAC equipment at the top of the kiosk for review and approval by Staff and one DRB member.
- 6. Provide a detail of the retaining wall for review and approval by Staff and one DRB member.

Mr. McAllister seconded. By way of roll call, the motion passed with a vote of 7-0-0.

ii. Northridge Plaza Site Improvements & Building Façade Upgrades, DRB-000903-2020

(Mr. Witmer recused himself from review of DRB-000903-2020 due to a professional conflict of interest. A Conflict of Interest form was completed, signed, and made a part of the record.)

Mr. Darnell presented the project as provided in the Board's agenda package. Staff had recommended denial as submitted for the reasons described in the Design Team/DRB Comment Sheet. However, since the agenda package was published, the applicant provided supplemental materials. Based on the supplemental submission, Staff recommends approval with the following conditions:

- 1. Provide a lighting plan and manufacturers cut sheet that illustrates the canopy light levels meet LMO requirements.
- 2. Provide a conduit routing plan for the canopy for review and approval by Staff.
- 3. Revise the planting plan for Staff review and approval to:
 - a. Add canopy trees to western property line
 - b. Change Magnolia Little Gem to straight species Magnolia to be placed along the theater wall
- 4. Provide trenching plan for Staff review and approval.
- 5. Provide a hardscape plan for Staff review and approval illustrating where:
 - a. New walks will replace existing walks
 - b. Existing walks are removed

Chairman Strecker asked if the applicant would like to add to Staff's narrative. The applicant presented statements regarding the project and answered questions from the Board. The Board discussed the application at length with the applicant. The Board expressed concern that the applicant has not addressed substantial comments provided by the Board in their previous meetings. The Board advised the applicant to go back and address all previous DRB conditions of approval, address the big picture elements conveyed in the Board's comments, and continue improving the details of the project. The Board reiterated some of their comments to address the theater wall; address the privacy wall along the Mathews Drive side and the backside of the plaza; address the canopy so it more closely matches the existing canopy design and provide detail; consider increasing the height from sidewalk to bottom of fascia to 9-10 feet to help reduce the parapet height and make pedestrians feel less compressed; provide more details on the wall section; provide a lighting plan and manufacturers cut sheet; substitute the Caribbean Coral color with a nature blending color like the proposed Beach

House or Sierra Tan; the Nichiha Redwood Cement Paneling appears to be a stick-on element instead it being part of the architecture which would help the look of the parapet.

Following the discussion, the application was withdrawn at the applicant's request. No action was taken by the Board on the application.

b. New Development – Conceptual

i. Palmetto Bay Lodges, DRB-000901-2020

(Mr. Witmer recused himself from review of DRB-000901-2020 due to a professional conflict of interest. A Conflict of Interest form was completed, signed, and made a part of the record.)

Mr. Darnell presented the project as provided in the Board's agenda package. Staff recommends denial for the reasons described in the Design Team/DRB Comment Sheet.

Chairman Strecker asked if the applicant would like to add to Staff's narrative. The applicant thanked Staff for their detailed review of the project. The applicant indicated that due to the substantial comments from Staff that need to be addressed, the intent is to get the Board's input on the application and withdraw it prior to any action. The Board generally agreed with the Staff comments that need to be addressed. The Board provided comments on various aspects of the project, including: conceptually the architecture is in keeping with the Design Guide: determine if the building needs to be raised per flood requirements as it will impact the architecture; consider using the drive aisle option with less pavement and more area for greenspace; provide parking alternative if waiver not granted; determine the stacking distance required at the gate area; revise the colors to be more nature blending with lower contrast; provide details of dumpster enclosure, bike racks, windows, and HVAC with physical and landscape screenings all the way around; add more overstory trees; landscape buffer between building and pavement; add more plantings around the open lawn area; revise the gate to be more in proportion with the fence; concern the fencing appears like hog-wire fencing; consider saving trees in the buffer or provide sufficient reason for removal; consider a turn-around space for vehicles toward the back of the site.

Following the discussion, the application was withdrawn at the applicant's request. No action was taken by the Board on the application.

ii. Cordillo Tennis Courts Phase 2, DRB-000991-2020

(Mr. Strecker recused himself from review of DRB-000991-2020 due to a professional conflict of interest. A Conflict of Interest form was completed, signed, and made a part of the record.)

Mr. Darnell presented the project as provided in the Board's agenda package. Staff recommends approval with the following conditions: Staff comments as described in the Design Team/DRB Comment Sheet shall be included in the NOA and adequately addressed by the applicant in the Final application.

Acting Chairman Gentemann asked if the applicant would like to add to Staff's narrative. The applicant had no comments to add to Staff's narrative. The Board agreed with the Staff recommendation and made brief comments on the application. Following the discussion, Acting Chairman Gentemann asked for a motion.

Mr. McAllister made a motion to approve DRB-000991-2020 with the following conditions:

1. The conditions described in the Design Team/DRB Comment Sheet shall be addressed in the Final application.

Ms. Foss seconded. By way of roll call, the motion passed with a vote of 6-0-0.

7. Adjournment

The meeting was adjourned at 12:09 p.m.

Submitted by: Teresa Haley, Secretary

Approved: [DATE]





Town of Hilton Head Island

Community Development Department

One Town Center Court Hilton Head Island, SC 29928 Phone: 843-341-4757 Fax: 843-842-8908

www.hiltonheadislandsc.gov

FOR OFFIC	TAL USE ONLY
Date Received:	
Accepted by:	
DRB #:	
Meeting Date:	

CORRIDOR REVIEW, MAJOR DESIGN REVIEW BOARD (DRB) SUBMITTAL REQUIREMENTS Digital Submissions may be accepted via e-mail by calling 843-341-4757. Project Category: Concept Approval – Proposed Development Final Approval – Proposed Development Sign Submittal Requirements for All projects: Private Architectural Review Board (ARB) Notice of Action (if applicable): When a project is within the jurisdiction of an ARB, the applicant shall submit such ARB's written notice of action per LMO Section 16-2-103.1.4.b.iii.01. Submitting an application to the ARB to meet this requirement is the responsibility of the applicant. Filing Fee: Concept Approval-Proposed Development \$175, Final Approval – Proposed Development \$175, Alterations/Additions \$100, Signs \$25; cash or check made payable to the Town of Hilton Head Island. Additional Submittal Requirements: Concept Approval – Proposed Development A survey (1"=30" minimum scale) of property lines, existing topography and the location of trees meeting the tree protection regulations of Sec. 16-6-104.C.2, and if applicable, location of bordering streets, marshes and beaches. A site analysis study to include specimen trees, access, significant topography, wetlands, buffers, setbacks, views, orientation and other site features that may influence design. A draft written narrative describing the design intent of the project, its goals and objectives and how it reflects the site analysis results. Context photographs of neighboring uses and architectural styles	pplicant/Agent Name: Mw Suy wt Company: June Bistro	
Project Name: Project Address: Project Category: Projec		a
CORRIDOR REVIEW, MAJOR DESIGN REVIEW BOARD (DRB) SUBMITTAL REQUIREMENTS Digital Submissions may be accepted via e-mail by calling 843-341-4757. Project Category: Concept Approval – Proposed Development Final Approval – Proposed Development Final Approval – Proposed Development Sign Submittal Requirements for All projects: Private Architectural Review Board (ARB) Notice of Action (if applicable): When a project is within the jurisdiction of an ARB, the applicant shall submit such ARB's written notice of action per LMO Section 16-2-103.1.4.b.iii.01. Submitting an application to the ARB to meet this requirement is the responsibility of the applicant. Filing Fee: Concept Approval-Proposed Development \$175, Final Approval – Proposed Development \$175, Alterations/Additions \$100, Signs \$25; cash or check made payable to the Town of Hilton Head Island. Additional Submittal Requirements: Concept Approval – Proposed Development A survey (1"=30' minimum scale) of property lines, existing topography and the location of trees meeting the tree protection regulations of Sec. 16-6-104.C.2, and if applicable, location of bordering streets, marshes and beaches. A site analysis study to include specimen trees, access, significant topography, wetlands, buffers, setbacks, views, orientation and other site features that may influence design. A draft written narrative describing the design intent of the project, its goals and objectives and how it reflects the site analysis results. Context photography of neighboring uses and architectural styles		7
CORRIDOR REVIEW, MAJOR DESIGN REVIEW BOARD (DRB) SUBMITTAL REQUIREMENTS Digital Submissions may be accepted via e-mail by calling 843-341-4757. Project Category: Concept Approval – Proposed Development Final Approval – Proposed Development Final Approval – Proposed Development Sign Submittal Requirements for All projects: Private Architectural Review Board (ARB) Notice of Action (if applicable): When a project is within the jurisdiction of an ARB, the applicant shall submit such ARB's written notice of action per LMO Section 16-2-103.1.4.b.iii.01. Submitting an application to the ARB to meet this requirement is the responsibility of the applicant. Filing Fee: Concept Approval-Proposed Development \$175, Final Approval – Proposed Development \$175, Alterations/Additions \$100, Signs \$25; cash or check made payable to the Town of Hilton Head Island. Additional Submittal Requirements: Concept Approval – Proposed Development A survey (1"=30' minimum scale) of property lines, existing topography and the location of trees meeting the tree protection regulations of Sec. 16-6-104.C.2, and if applicable, location of bordering streets, marshes and beaches. A site analysis study to include specimen trees, access, significant topography, wetlands, buffers, setbacks, views, orientation and other site features that may influence design. A draft written narrative describing the design intent of the project, its goals and objectives and how it reflects the site analysis results. Context photography of neighboring uses and architectural styles	roject Name: Project Address: 28 The Her Cove In	2
CORRIDOR REVIEW, MAJOR DESIGN REVIEW BOARD (DRB) SUBMITTAL REQUIREMENTS Digital Submissions may be accepted via e-mail by calling 843-341-4757. Project Category: Concept Approval – Proposed Development Final Approval – Proposed Development Final Approval – Proposed Development Final Approval – Proposed Development Sign Submittal Requirements for Ail projects: Private Architectural Review Board (ARB) Notice of Action (if applicable): When a project is within the jurisdiction of an ARB, the applicant shall submit such ARB's written notice of action per LMO Section 16-2-103.1.4.b.iii.01. Submitting an application to the ARB to meet this requirement is the responsibility of the applicant. Filling Fee: Concept Approval-Proposed Development \$175, Final Approval – Proposed Development \$175, Alterations/Additions \$100, Signs \$25; cash or check made payable to the Town of Hilton Head Island. Additional Submittal Requirements: Concept Approval – Proposed Development A survey (1"=30" minimum scale) of property lines, existing topography and the location of trees meeting the tree protection regulations of Sec. 16-6-104.C.2, and if applicable, location of bordering streets, marshes and beaches. A site analysis study to include specimen trees, access, significant topography, wetlands, buffers, setbacks, views, orientation and other site features that may influence design. A draft written narrative describing the design intent of the project, its goals and objectives and how it reflects the site analysis results. Context photographs of neighboring uses and architectural styles	arcel Number [PIN]: R/10 00B0026 0000 #109	0
CORRIDOR REVIEW, MAJOR DESIGN REVIEW BOARD (DRB) SUBMITTAL REQUIREMENTS Digital Submissions may be accepted via e-mail by calling 843-341-4757. Project Category: Concept Approval – Proposed Development Final Approval – Proposed Development Final Approval – Proposed Development Private Architectural Review Board (ARB) Notice of Action (if applicable): When a project is within the jurisdiction of an ARB, the applicant shall submit such ARB's written notice of action per LMO Section 16-2-103.1.4.b.iii.01. Submitting an application to the ARB to meet this requirement is the responsibility of the applicant. Filing Fee: Concept Approval-Proposed Development \$175, Final Approval – Proposed Development \$175, Alterations/Additions \$100, Signs \$25; cash or check made payable to the Town of Hilton Head Island. Additional Submittal Requirements: Concept Approval – Proposed Development A survey (1"=30' minimum scale) of property lines, existing topography and the location of trees meeting the tree protection regulations of Sec. 16-6-104.C.2, and if applicable, location of bordering streets, marshes and beaches. A site analysis study to include specimen trees, access, significant topography, wetlands, buffers, setbacks, views, orientation and other site features that may influence design. A draft written narrative describing the design intent of the project, its goals and objectives and how it reflects the site analysis results. Context photographs of neighboring uses and architectural styles	1	
Digital Submissions may be accepted via e-mail by calling 843-341-4757. Project Category: Concept Approval – Proposed Development Final Approval – Proposed Development Sign Submittal Requirements for All projects: Private Architectural Review Board (ARB) Notice of Action (if applicable): When a project is within the jurisdiction of an ARB, the applicant shall submit such ARB's written notice of action per LMO Section 16-2-103.1.4.b.iii.01. Submitting an application to the ARB to meet this requirement is the responsibility of the applicant. Filing Fee: Concept Approval-Proposed Development \$175, Final Approval – Proposed Development \$175, Alterations/Additions \$100, Signs \$25; cash or check made payable to the Town of Hilton Head Island. Additional Submittal Requirements: Concept Approval – Proposed Development A survey (1"=30" minimum scale) of property lines, existing topography and the location of trees meeting the tree protection regulations of Sec. 16-6-104.C.2, and if applicable, location of bordering streets, marshes and beaches A site analysis study to include specimen trees, access, significant topography, wetlands, buffers, setbacks, views, orientation and other site features that may influence design A draft written narrative describing the design intent of the project, its goals and objectives and how it reflects the site analysis results Context photographs of neighboring uses and architectural styles		
Digital Submissions may be accepted via e-mail by calling 843-341-4757. Project Category: Concept Approval – Proposed Development Final Approval – Proposed Development Sign Submittal Requirements for All projects: Private Architectural Review Board (ARB) Notice of Action (if applicable): When a project is within the jurisdiction of an ARB, the applicant shall submit such ARB's written notice of action per LMO Section 16-2-103.1.4.b.iii.01. Submitting an application to the ARB to meet this requirement is the responsibility of the applicant. Filing Fee: Concept Approval-Proposed Development \$175, Final Approval – Proposed Development \$175, Alterations/Additions \$100, Signs \$25; cash or check made payable to the Town of Hilton Head Island. Additional Submittal Requirements: Concept Approval – Proposed Development A survey (1"=30" minimum scale) of property lines, existing topography and the location of trees meeting the tree protection regulations of Sec. 16-6-104.C.2, and if applicable, location of bordering streets, marshes and beaches A site analysis study to include specimen trees, access, significant topography, wetlands, buffers, setbacks, views, orientation and other site features that may influence design A draft written narrative describing the design intent of the project, its goals and objectives and how it reflects the site analysis results Context photographs of neighboring uses and architectural styles	CODDIDOD DEVIEW MAJOD	
Digital Submissions may be accepted via e-mail by calling 843-341-4757.		
Project Category: Concept Approval – Proposed Development Final Approval – Proposed Development Sign Submittal Requirements for All projects: Private Architectural Review Board (ARB) Notice of Action (if applicable): When a project is within the jurisdiction of an ARB, the applicant shall submit such ARB's written notice of action per LMO Section 16-2-103.I.4.b.iii.01. Submitting an application to the ARB to meet this requirement is the responsibility of the applicant. Filing Fee: Concept Approval-Proposed Development \$175, Final Approval – Proposed Development \$175, Alterations/Additions \$100, Signs \$25; cash or check made payable to the Town of Hilton Head Island. Additional Submittal Requirements: Concept Approval – Proposed Development A survey (1"=30" minimum scale) of property lines, existing topography and the location of trees meeting the tree protection regulations of Sec. 16-6-104.C.2, and if applicable, location of bordering streets, marshes and beaches. A site analysis study to include specimen trees, access, significant topography, wetlands, buffers, setbacks, views, orientation and other site features that may influence design. A draft written narrative describing the design intent of the project, its goals and objectives and how it reflects the site analysis results. Context photographs of neighboring uses and architectural styles	DESIGN REVIEW BOARD (DRB) SUBMITTAL REQUIREMENTS	
Project Category: Concept Approval – Proposed Development Final Approval – Proposed Development Sign Submittal Requirements for All projects: Private Architectural Review Board (ARB) Notice of Action (if applicable): When a project is within the jurisdiction of an ARB, the applicant shall submit such ARB's written notice of action per LMO Section 16-2-103.I.4.b.iii.01. Submitting an application to the ARB to meet this requirement is the responsibility of the applicant. Filing Fee: Concept Approval-Proposed Development \$175, Final Approval – Proposed Development \$175, Alterations/Additions \$100, Signs \$25; cash or check made payable to the Town of Hilton Head Island. Additional Submittal Requirements: Concept Approval – Proposed Development A survey (1"=30" minimum scale) of property lines, existing topography and the location of trees meeting the tree protection regulations of Sec. 16-6-104.C.2, and if applicable, location of bordering streets, marshes and beaches. A site analysis study to include specimen trees, access, significant topography, wetlands, buffers, setbacks, views, orientation and other site features that may influence design. A draft written narrative describing the design intent of the project, its goals and objectives and how it reflects the site analysis results. Context photographs of neighboring uses and architectural styles	Digital Submissions may be accepted via e-mail by calling 843_341_4757	
Concept Approval – Proposed Development Submittal Requirements for All projects: Private Architectural Review Board (ARB) Notice of Action (if applicable): When a project is within the jurisdiction of an ARB, the applicant shall submit such ARB's written notice of action per LMO Section 16-2-103.1.4.b.iii.01. Submitting an application to the ARB to meet this requirement is the responsibility of the applicant. Filing Fee: Concept Approval-Proposed Development \$175, Final Approval – Proposed Development \$175, Alterations/Additions \$100, Signs \$25; cash or check made payable to the Town of Hilton Head Island. Additional Submittal Requirements: Concept Approval – Proposed Development A survey (1"=30' minimum scale) of property lines, existing topography and the location of trees meeting the tree protection regulations of Sec. 16-6-104.C.2, and if applicable, location of bordering streets, marshes and beaches. A site analysis study to include specimen trees, access, significant topography, wetlands, buffers, setbacks, views, orientation and other site features that may influence design. A draft written narrative describing the design intent of the project, its goals and objectives and how it reflects the site analysis results. Context photographs of neighboring uses and architectural styles		
Submittal Requirements for All projects: Private Architectural Review Board (ARB) Notice of Action (if applicable): When a project is within the jurisdiction of an ARB, the applicant shall submit such ARB's written notice of action per LMO Section 16-2-103.I.4.b.iii.01. Submitting an application to the ARB to meet this requirement is the responsibility of the applicant. Filing Fee: Concept Approval-Proposed Development \$175, Final Approval – Proposed Development \$175, Alterations/Additions \$100, Signs \$25; cash or check made payable to the Town of Hilton Head Island. Additional Submittal Requirements: Concept Approval – Proposed Development A survey (1"=30" minimum scale) of property lines, existing topography and the location of trees meeting the tree protection regulations of Sec. 16-6-104.C.2, and if applicable, location of bordering streets, marshes and beaches. A site analysis study to include specimen trees, access, significant topography, wetlands, buffers, setbacks, views, orientation and other site features that may influence design. A draft written narrative describing the design intent of the project, its goals and objectives and how it reflects the site analysis results. Context photographs of neighboring uses and architectural styles		
Submittal Requirements for All projects: Private Architectural Review Board (ARB) Notice of Action (if applicable): When a project is within the jurisdiction of an ARB, the applicant shall submit such ARB's written notice of action per LMO Section 16-2-103.I.4.b.iii.01. Submitting an application to the ARB to meet this requirement is the responsibility of the applicant. Filing Fee: Concept Approval-Proposed Development \$175, Final Approval – Proposed Development \$175, Alterations/Additions \$100, Signs \$25; cash or check made payable to the Town of Hilton Head Island. Additional Submittal Requirements: Concept Approval – Proposed Development A survey (1"=30" minimum scale) of property lines, existing topography and the location of trees meeting the tree protection regulations of Sec. 16-6-104.C.2, and if applicable, location of bordering streets, marshes and beaches. A site analysis study to include specimen trees, access, significant topography, wetlands, buffers, setbacks, views, orientation and other site features that may influence design. A draft written narrative describing the design intent of the project, its goals and objectives and how it reflects the site analysis results. Context photographs of neighboring uses and architectural styles	P' 14	
Private Architectural Review Board (ARB) Notice of Action (if applicable): When a project is within the jurisdiction of an ARB, the applicant shall submit such ARB's written notice of action per LMO Section 16-2-103.I.4.b.iii.01. Submitting an application to the ARB to meet this requirement is the responsibility of the applicant. Filing Fee: Concept Approval-Proposed Development \$175, Final Approval – Proposed Development \$175, Alterations/Additions \$100, Signs \$25; cash or check made payable to the Town of Hilton Head Island. Additional Submittal Requirements: Concept Approval – Proposed Development A survey (1"=30' minimum scale) of property lines, existing topography and the location of trees meeting the tree protection regulations of Sec. 16-6-104.C.2, and if applicable, location of bordering streets, marshes and beaches. A site analysis study to include specimen trees, access, significant topography, wetlands, buffers, setbacks, views, orientation and other site features that may influence design. A draft written narrative describing the design intent of the project, its goals and objectives and how it reflects the site analysis results. Context photographs of neighboring uses and architectural styles		
jurisdiction of an ARB, the applicant shall submit such ARB's written notice of action per LMO Section 16-2-103.I.4.b.iii.01. Submitting an application to the ARB to meet this requirement is the responsibility of the applicant. Filing Fee: Concept Approval-Proposed Development \$175, Final Approval – Proposed Development \$175, Alterations/Additions \$100, Signs \$25; cash or check made payable to the Town of Hilton Head Island. Additional Submittal Requirements: Concept Approval – Proposed Development A survey (1"=30' minimum scale) of property lines, existing topography and the location of trees meeting the tree protection regulations of Sec. 16-6-104.C.2, and if applicable, location of bordering streets, marshes and beaches. A site analysis study to include specimen trees, access, significant topography, wetlands, buffers, setbacks, views, orientation and other site features that may influence design. A draft written narrative describing the design intent of the project, its goals and objectives and how it reflects the site analysis results. Context photographs of neighboring uses and architectural styles	Submittal Requirements for All projects:	
jurisdiction of an ARB, the applicant shall submit such ARB's written notice of action per LMO Section 16-2-103.I.4.b.iii.01. Submitting an application to the ARB to meet this requirement is the responsibility of the applicant. Filing Fee: Concept Approval-Proposed Development \$175, Final Approval – Proposed Development \$175, Alterations/Additions \$100, Signs \$25; cash or check made payable to the Town of Hilton Head Island. Additional Submittal Requirements: Concept Approval – Proposed Development A survey (1"=30' minimum scale) of property lines, existing topography and the location of trees meeting the tree protection regulations of Sec. 16-6-104.C.2, and if applicable, location of bordering streets, marshes and beaches. A site analysis study to include specimen trees, access, significant topography, wetlands, buffers, setbacks, views, orientation and other site features that may influence design. A draft written narrative describing the design intent of the project, its goals and objectives and how it reflects the site analysis results. Context photographs of neighboring uses and architectural styles	Private Architectural Review Board (ARB) Notice of Action (if applicable): When a project is within the	
Filing Fee: Concept Approval-Proposed Development \$175, Final Approval – Proposed Development \$175, Alterations/Additions \$100, Signs \$25; cash or check made payable to the Town of Hilton Head Island. Additional Submittal Requirements: Concept Approval – Proposed Development A survey (1"=30' minimum scale) of property lines, existing topography and the location of trees meeting the tree protection regulations of Sec. 16-6-104.C.2, and if applicable, location of bordering streets, marshes and beaches. A site analysis study to include specimen trees, access, significant topography, wetlands, buffers, setbacks, views, orientation and other site features that may influence design. A draft written narrative describing the design intent of the project, its goals and objectives and how it reflects the site analysis results. Context photographs of neighboring uses and architectural styles	jurisdiction of an ARB, the applicant shall submit such ARB's written notice of action per LMO Section 16-	
Filing Fee: Concept Approval-Proposed Development \$175, Final Approval – Proposed Development \$175, Alterations/Additions \$100, Signs \$25; cash or check made payable to the Town of Hilton Head Island. Additional Submittal Requirements: Concept Approval – Proposed Development A survey (1"=30' minimum scale) of property lines, existing topography and the location of trees meeting the tree protection regulations of Sec. 16-6-104.C.2, and if applicable, location of bordering streets, marshes and beaches. A site analysis study to include specimen trees, access, significant topography, wetlands, buffers, setbacks, views, orientation and other site features that may influence design. A draft written narrative describing the design intent of the project, its goals and objectives and how it reflects the site analysis results. Context photographs of neighboring uses and architectural styles	2-103.1.4.b.iii.01. Submitting an application to the ARB to meet this requirement is the <u>responsibility of the</u> applicant.	
Additional Submittal Requirements: Concept Approval – Proposed Development A survey (1"=30' minimum scale) of property lines, existing topography and the location of trees meeting the tree protection regulations of Sec. 16-6-104.C.2, and if applicable, location of bordering streets, marshes and beaches. A site analysis study to include specimen trees, access, significant topography, wetlands, buffers, setbacks, views, orientation and other site features that may influence design. A draft written narrative describing the design intent of the project, its goals and objectives and how it reflects the site analysis results. Context photographs of neighboring uses and architectural styles		
Additional Submittal Requirements: Concept Approval – Proposed Development A survey (1"=30' minimum scale) of property lines, existing topography and the location of trees meeting the tree protection regulations of Sec. 16-6-104.C.2, and if applicable, location of bordering streets, marshes and beaches. A site analysis study to include specimen trees, access, significant topography, wetlands, buffers, setbacks, views, orientation and other site features that may influence design. A draft written narrative describing the design intent of the project, its goals and objectives and how it reflects the site analysis results. Context photographs of neighboring uses and architectural styles	Filing Fee: Concept Approval-Proposed Development \$175, Final Approval – Proposed Development \$175,	
Concept Approval – Proposed Development A survey (1"=30' minimum scale) of property lines, existing topography and the location of trees meeting the tree protection regulations of Sec. 16-6-104.C.2, and if applicable, location of bordering streets, marshes and beaches. A site analysis study to include specimen trees, access, significant topography, wetlands, buffers, setbacks, views, orientation and other site features that may influence design. A draft written narrative describing the design intent of the project, its goals and objectives and how it reflects the site analysis results. Context photographs of neighboring uses and architectural styles	Alterations/Additions \$100, Signs \$25; cash or check made payable to the Town of Hilton Head Island.	
A survey (1"=30' minimum scale) of property lines, existing topography and the location of trees meeting the tree protection regulations of Sec. 16-6-104.C.2, and if applicable, location of bordering streets, marshes and beaches. A site analysis study to include specimen trees, access, significant topography, wetlands, buffers, setbacks, views, orientation and other site features that may influence design. A draft written narrative describing the design intent of the project, its goals and objectives and how it reflects the site analysis results. Context photographs of neighboring uses and architectural styles	Additional Submittal Requirements:	
Tree protection regulations of Sec. 16-6-104.C.2, and if applicable, location of bordering streets, marshes and beaches. A site analysis study to include specimen trees, access, significant topography, wetlands, buffers, setbacks, views, orientation and other site features that may influence design. A draft written narrative describing the design intent of the project, its goals and objectives and how it reflects the site analysis results. Context photographs of neighboring uses and architectural styles	Concept Approval – Proposed Development	
A site analysis study to include specimen trees, access, significant topography, wetlands, buffers, setbacks, views, orientation and other site features that may influence design. A draft written narrative describing the design intent of the project, its goals and objectives and how it reflects the site analysis results. Context photographs of neighboring uses and architectural styles	A survey (1"=30' minimum scale) of property lines, existing topography and the location of trees meeting the	
A draft written narrative describing the design intent of the project, its goals and objectives and how it reflects the site analysis results. Context photographs of neighboring uses and architectural styles	beaches.	
A draft written narrative describing the design intent of the project, its goals and objectives and how it reflects the site analysis results. Context photographs of neighboring uses and architectural styles	A site analysis study to include specimen trees, access, significant topography, wetlands, buffers, setbacks	
Context photographs of neighboring uses and architectural styles	views, orientation and other site features that may influence design.	
Context photographs of neighboring uses and architectural styles	reflects the site analysis results	
	Context photographs of neighboring uses and architectural styles	
Conceptual site plan (to scale) showing proposed location of new structures, parking gross and landscaring	Conceptual site plan (to scale) showing proposed location of new structures, parking grees and landscaring	
Conceptual sketches of primary exterior elevations showing architectural character of the proposed development, materials, colors, shadow lines and landscaping.	——— Conceptual sketches of prilliary exterior elevations showing architectural character of the managed	

Additional Submittal Requirements: Final Approval – Proposed Development A final written narrative describing how the project conforms with the conceptual approval and design review guidelines of Sec. 16-3-106.F.3. Final site development plan meeting the requirements of Appendix D: D-6.F. Final site lighting and landscaping plans meeting the requirements of Appendix D: D-6.H and D-6.I. Final floor plans and elevation drawings (1/8"=1'-0" minimum scale) showing exterior building materials colors with architectural sections and details to adequately describe the project. A color board (11"x17" maximum) containing actual color samples of all exterior finishes, keyed to the elevations, and indicating the manufacturer's name and color designation. Any additional information requested by the Design Review Board at the time of concept approval, such scale model or color renderings, that the Board finds necessary in order to act on a final application.	
Additional Submittal Requirements: Alterations/Additions — All of the materials required for final approval of proposed development as listed above, plus the following additional materials. — A survey (1"=30' minimum scale) of property lines, existing topography and the location of trees meeting tree protection regulations of Sec. 16-6-104.C.2, and if applicable, location of bordering streets, marshes beaches. — Photographs of existing structure.	the .
Additional Submittal Requirements: Signs Accurate color rendering of sign showing dimensions, type of lettering, materials and actual color sample For freestanding signs: Site plan (1"=30' minimum scale) showing location of sign in relation to buildings, parking, existing sign and property lines. Proposed landscaping plan. For wall signs: Photograph or drawing of the building depicting the proposed location of the sign. Location, fixture type, and wattage of any proposed lighting.	
Note: All application items must be received by the deadline date in order to be reviewed by the DRB per LMO Appendix D: De A representative for each agenda item is strongly encouraged to attend the meeting. Are there recorded private covenants and/or restrictions that are contrary to, conflict with, or prohibit the proposed request? If yes, a copy of the private covenants and/or restrictions must be submitted withis application. YES NO	
To the best of my knowledge, the information on this application and all additional documentation is factual, and complete. I hereby agree to abide by all conditions of any approvals granted by the Town of I Head Island. I understand that such conditions shall apply to the subject property only and are a rigological property of the subject property only and are a rigological property.	
I further understand that in the event of a State of Emergency due to a Disaster, the review and approval set forth in the Land Management Ordinance may be suspended.	times
SIGNATURE	

Last Revised 01/21/15


Jane's Patio Repaint

The applicant is seeking approval, after the fact, of the current patio shelter color. The columns and ceiling of the patio shelter have been painted Sherwin William 7636 Origami White earlier this year without approval from the DRB. The original color was Sherwin Williams 7076 Web Gray which is carried through onto the façade of the restaurant.



Color Match to Jane Servie Yard SW 7636 259-C3 Origami White

Color Match to Fabrik































DESIGN TEAM/DRB COMMENT SHEET

The comments below are staff recommendations to the Design Review Board (DRB) and do NOT constitute DRB approval or denial.

PROJECT NAME:	Jane's Bistro	DRB#: DRB-001199-2020
DATE: 06/16/2020		
RECOMMENDATION RECOMMENDED CONTROL Staff recommends app	CONDITIONS:	Conditions Denial Conditions D
MISC COMMEN	TS/QUESTIONS	
1. The original colo	or of the patio structure matched the cornice of the buil	ling.
2. Origami White w	vas not an approved Shelter Cove color and has not be	n used on the building noted in this application.



Town of Hilton Head Island

Community Development Department One Town Center Court

Hilton Head Island, SC 29928
Phone: 843-341-4757 Fax: 843-842-8908

www.hiltonheadislandsc.gov

FOR OFFICIAL USE ONLY	٦
Date Received:	
Accepted by:	
DRB #:	_
Meeting Date:	

Applicant/Agent Name: Juay Blackwell Company: Enlog, INC.
Mailing Address: P.O. Box 95 City: Aiken State: SC Zip: 29802
Telephone: (803)648-1714 Fax: (803) 649-7130 E-mail: JUACKWEN JENIOEINC. COM
Project Name: Circle K Project Address: 2 LAgoon Rd. HHI, SC
Parcel Number [PIN]: R 5 5 2 0 1 8 0 0 6 0 0 3 8 0 0 0 Zoning District:
CORRIDOR REVIEW, MAJOR
DESIGN REVIEW BOARD (DRB) SUBMITTAL REQUIREMENTS
Digital Submissions may be accepted via e-mail by calling 843-341-4757.
Project Category:
Concept Approval – Proposed DevelopmentAlteration/Addition
Final Approval – Proposed DevelopmentSign
Submittal Requirements for All projects:
Private Architectural Review Board (ARB) Notice of Action (if applicable): When a project is within the jurisdiction of an ARB, the applicant shall submit such ARB's written notice of action per LMO Section 16-2-103.I.4.b.iii.01. Submitting an application to the ARB to meet this requirement is the responsibility of the applicant.
Filing Fee: Concept Approval-Proposed Development \$175, Final Approval – Proposed Development \$175, Alterations/Additions \$100, Signs \$25; cash or check made payable to the Town of Hilton Head Island.
Additional Submittal Requirements:
Concept Approval – Proposed Development A survey (1"=30' minimum scale) of property lines, existing topography and the location of trees meeting the
tree protection regulations of Sec. 16-6-104.C.2, and if applicable, location of bordering streets, marshes and
beaches.
A site analysis study to include specimen trees, access, significant topography, wetlands, buffers, setbacks, views, orientation and other site features that may influence design.
A draft written narrative describing the design intent of the project, its goals and objectives and how it
reflects the site analysis results. Context photographs of neighboring uses and architectural styles.
Conceptual site plan (to scale) showing proposed location of new structures, parking areas and landscaping. Conceptual sketches of primary exterior elevations showing architectural character of the proposed development, materials, colors, shadow lines and landscaping.

Additional Submittal Requ Final Approval – Prop A final written n	
Final site develo	oment plan meeting the requirements of Appendix D: D-6.F. g and landscaping plans meeting the requirements of Appendix D: D-6.H and D-6.I.
colors with arch A color board (1 elevations, and i	and elevation drawings (1/8"=1'-0" minimum scale) showing exterior building materials and tectural sections and details to adequately describe the project. "x17" maximum) containing actual color samples of all exterior finishes, keyed to the adicating the manufacturer's name and color designation. formation requested by the Design Review Board at the time of concept approval, such as
, -	olor renderings, that the Board finds necessary in order to act on a final application.
Additional Submittal Requ Alterations/Additions All of the materi	irements: als required for final approval of proposed development as listed above, plus the following
	als. minimum scale) of property lines, existing topography and the location of trees meeting the gulations of Sec. 16-6-104.C.2, and if applicable, location of bordering streets, marshes and
Photographs of e	kisting structure.
Additional Submittal Requ	irements:
Accurate color re	endering of sign showing dimensions, type of lettering, materials and actual color samples.
For freestanding signs: Site plan (1"=30 and property line Proposed landsc	
,	awing of the building depicting the proposed location of the sign. type, and wattage of any proposed lighting.
Note: All application items r	nust be received by the deadline date in order to be reviewed by the DRB per LMO Appendix D: D-23.
A representative for each ag	enda item is strongly encouraged to attend the meeting.
	vate covenants and/or restrictions that are contrary to, conflict with, or prohibit of yes, a copy of the private covenants and/or restrictions must be submitted with S
factual, and complete. I	wledge, the information on this application and all additional documentation is true, hereby agree to abide by all conditions of any approvals granted by the Town of Hilton and that such conditions shall apply to the subject property only and are a right or a sale.
	in the event of a State of Emergency due to a Disaster, the review and approval times nagement Ordinance may be suspended.
thlorly woll	DATE S/22/20
SIGNATURE SIGNATURE	DATE
Last Revised 01/21/15	2



Circle K & Circle K/Shell



2 Lagoon Rd Hilton Head Island, SC SITE# 2721650

> DATE: 04/30/2020 FY21_CK_SHELL_2721650_HILTON HEAD ISLANDS_SC_H



Los Angeles • Knoxville

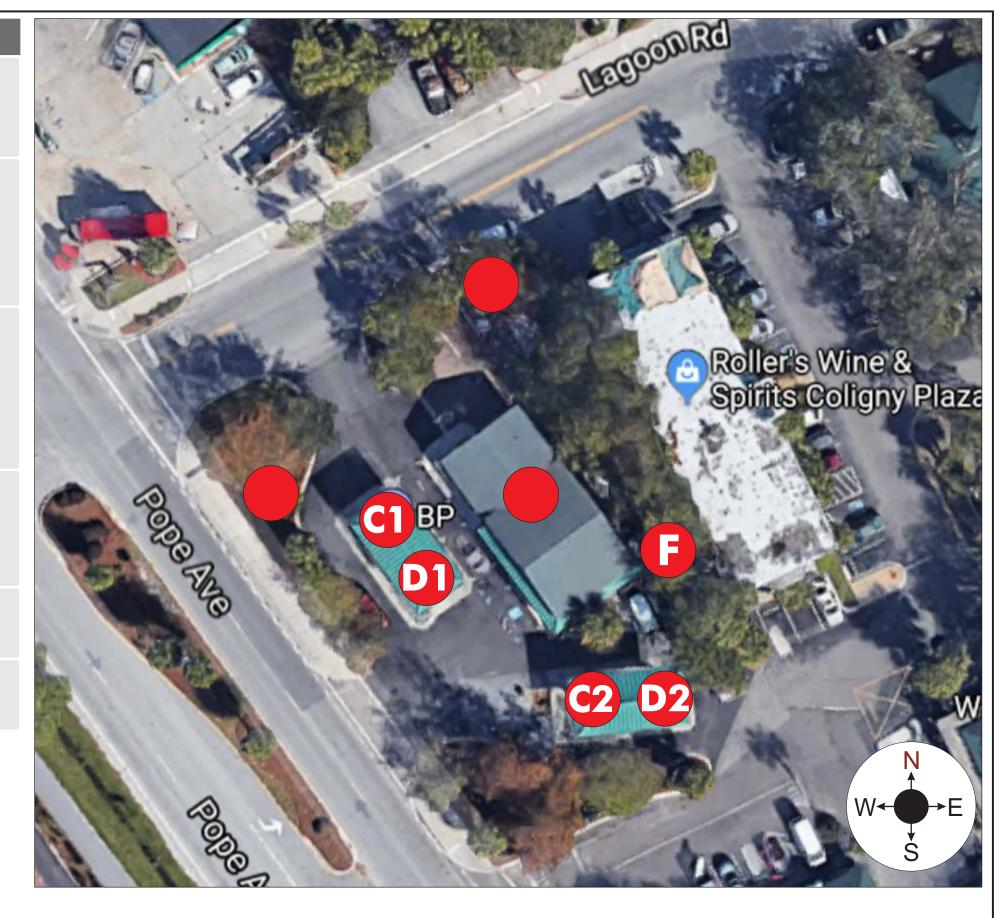
800-423-4283

www.SignResource.com

CIRCLE K FUEL - SCOPE OF WORK • Reface existing BP/Kangaroo faces with new Sandblasted CK nonilluminated wood sign MID Install new Unleaded pricer Sandblasted non-illuminated wood sign with track fonts Re-paint the address portion of the sign to match City Code Install new Circle K non-illuminated wooden building signS BUILDING • Paint the green roof portions of the building to Nuthatch • Paint bollards to Circle K specifications • The Ice Coolers are not in the scope of work. C1 & 2 NO ACM TO BE INSTALLED City restriction do not allow ACM on Canopy CANOPY -1&2 · Canopy to be painted Neutral Ground • Reimage dispensers to fuel brand specifications • Paint columns & islands to according to City guidelines **DISPENSERS** · Paint bollards according to City guidelines Install pump flags according to City guidelines **FORECOURT**



THIS RENDERING IS FOR REFERENCE AND PERMITTING PURPOSES ONLY ANY SEPARATE OR OPTIONAL COMPONENTS MUST BE ORDERED SEPARATELY



Site Overview

CIRCLE K FUEL - SCOPE OF WORK

MID

- Reface existing BP/Kangaroo faces with new Sandblasted CK nonilluminated wood sign
- Install new Unleaded pricer Sandblasted non-illuminated wood sign with track fonts
- Re-paint the address portion of the sign to match City Code

GLIDDEN A0273 RED EARTH
SW 7568 NEUTRAL GROUND
SW 6643 YAM
SW 6085 SIMPLIFY BEIGE
SW 7041 VAN DYKE BROWN

SRE APPROVED SURVEY REQUIRED PRIOR TO MANUFACTURING

EXISTING

TBD S

Sq.Ft

PROPOSED

TBD

Sq.Ft

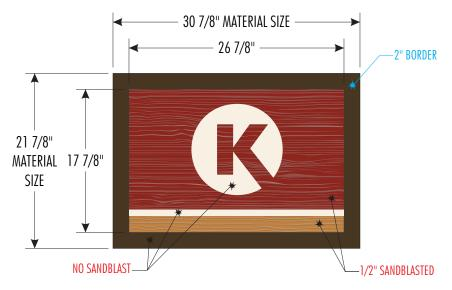


EXISTING TRACK PRICER UNSPECIFIED (subject to confirmation)

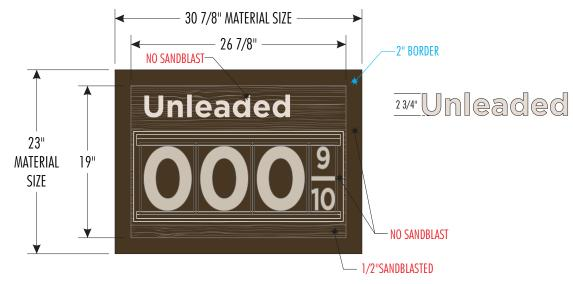
regular

2 LAGOON ROAD





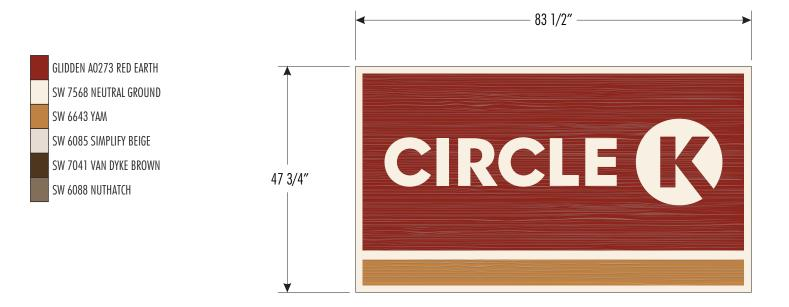
SANDBLASTED WOOD SIGN



SANDBLASTED WOOD SIGN

BUILDING **FRONT**

- Install new Circle K non-illuminated wooden building signS
 Paint the green roof portions of the building to Nuthatch
- Paint bollards to Circle K specifications
- The Ice Coolers are not in the scope of work.











BUILDING **REAR & SIDES**

- Install new Circle K non-illuminated wooden building signS
 Paint the green roof portions of the building to Nuthatch
- Paint bollards to Circle K specifications
- The Ice Coolers are not in the scope of work.



* SURVEY REQUIRED TO CONFIRM SIZE NEEDED ON THIS ELEVATION

EXISTING



PROPOSED



23.75

Sq.Ft

BUILDING **REAR & SIDES**


- Install new Circle K non-illuminated wooden building signS
 Paint the green roof portions of the building to Nuthatch
 Paint bollards to Circle K specifications
 The Ice Coolers are not in the scope of work.

GLIDDEN A0273 RED EARTH SW 7568 NEUTRAL GROUND SW 6643 YAM SW 6085 SIMPLIFY BEIGE SW 7041 VAN DYKE BROWN SW 6088 NUTHATCH

EXISTING



PROPOSED



C1&2

CANOPY-1&2

- NO ACM TO BE INSTALLED
- · City restriction do not allow ACM on Canopy
- Canopy to be painted Neutral Ground

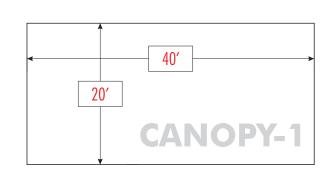


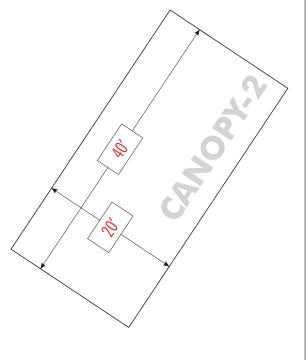
SITE OVERVIEW

tbd

HEIGHT OF ACM

BUILDING SIDE





MID1

Pope Ave -

A S


SCALE 1:350

-Lagoon Rd

EXISTING



EXISTING



NOT IN SCOPE OF WORK

CIRCLE K FUEL - SCOPE OF WORK

DISPENSERS &
FORECOURT

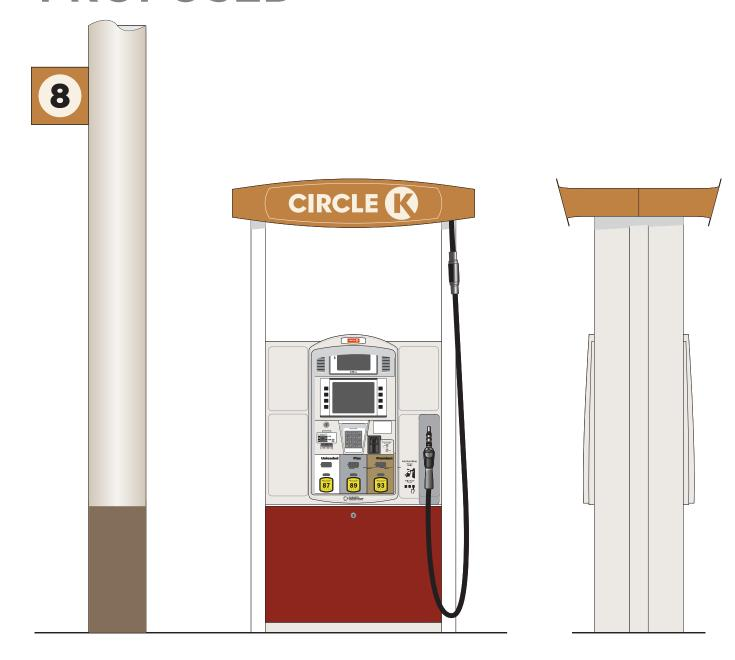
- Reimage dispensers to fuel brand specifications
- Paint columns & islands to according to City guidelines
- Paint bollards according to City guidelines
- Install pump flags according to City guidelines

EXISTING

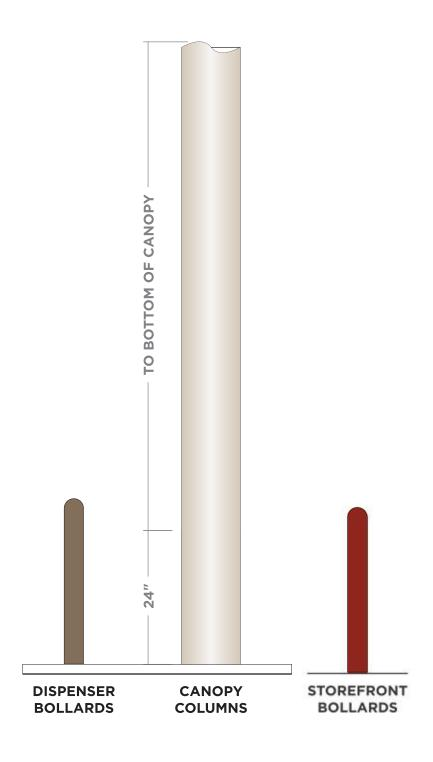




PROPOSED



BUILDING PAINT NOT IN SCOPE OF WORK



Circle	K - City required col	lor variation:
Sample	Description	Applied to
	Glidden Red Earth A0273	Building Sign Fascia Car Wash
	SW Yam SW 6643	Building Sign Fascia Column Flags
	Van Dyke Brown Sherwin Williams SW 7041	Diesel Door Skin CK Pricer (Diesel)
	Neutral Ground Sherwin Williams SW 7568	Buildings 30" above grade to top of fascia
	Nuthatch Sherwin Williams SW 6088	Buildings 30" to grade Bollards Enclosure
	Simplify Beige SW 6085	Dispensers Columns Air Pump

DESIGN TEAM/DRB COMMENT SHEET

The comments below are staff recommendations to the Design Review Board (DRB) and do NOT constitute DRB approval or denial.

PROJE	ECT NAME: Circle K	DRB#: DRB-1210-2020				
DATE:	June 16, 2020					
RECON	MMENDATION: Approval	Approval with Conditions	Denial			
RECON	MMENDED CONDITIONS:					
	Modifications are limited to pump and sig sign color is also not approved.	n rebranding. Building and canopy co	olor changes are not approved. Freestanding			
2.	Changeable copy maximum height is 8 inc	ches.				
3	Bollards and curbing are to match the stuc	cco building color on building /colum	ns			

ARCHITECTURAL DESIGN

DESIGN GUIDE/LMO CRITERIA	Complies Yes	No	Not Applicable	Comments or Conditions
Structure is designed to be appropriate to the neighborhood				The proposed modification to the trim, canopy and sign structure colors is not in keeping with the character of the surrounding Coligny development or with other elements on the building such as the storefront. The existing green roof and detailing is consistent with the surrounding development and other details on the site.



Town of Hilton Head Island

Community Development Department

One Town Center Court Hilton Head Island, SC 29928 Phone: 843-341-4757 Fax: 843-842-8908

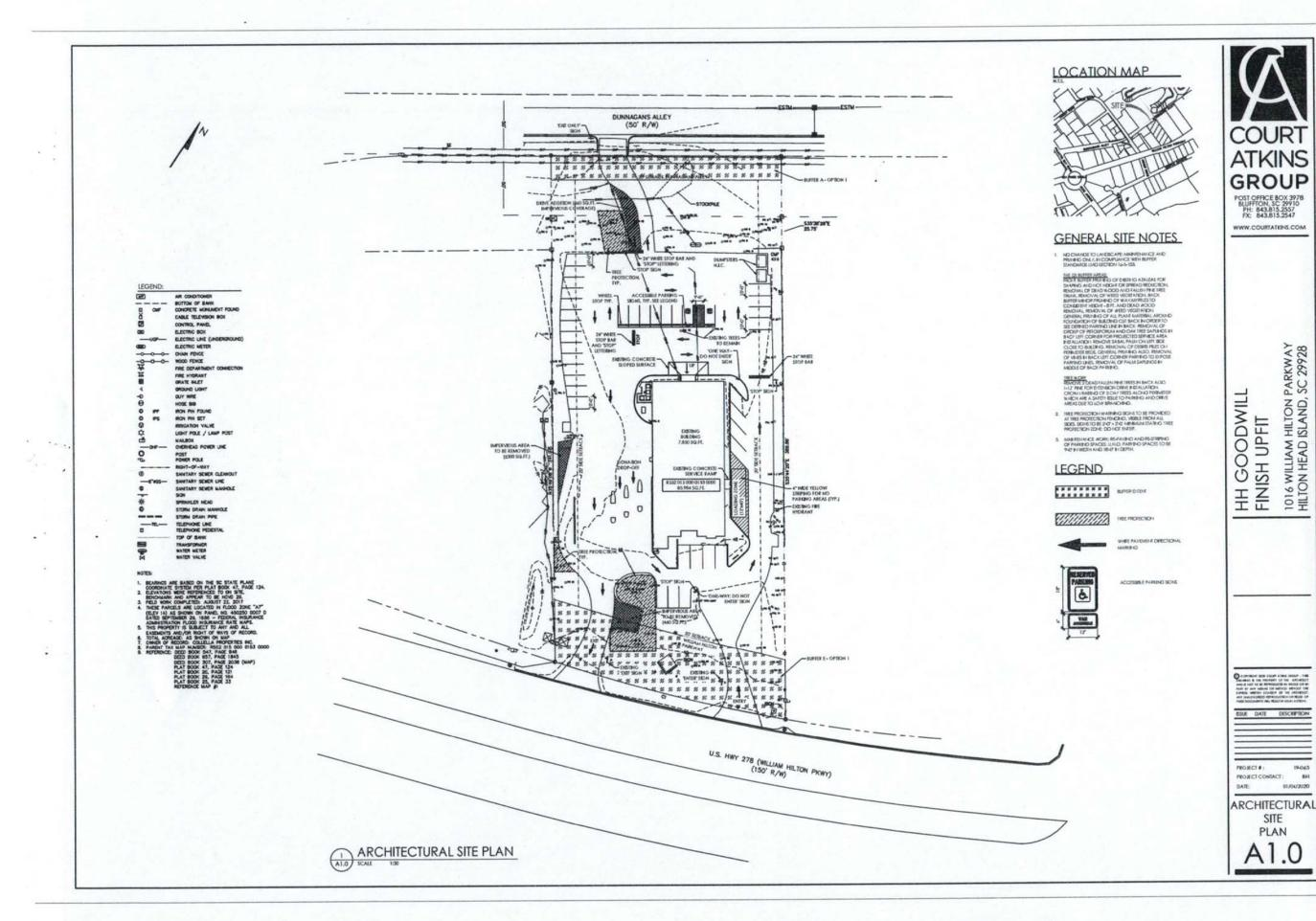
www.hiltonheadislandsc.gov

FOR OFFICIAL U	SE ONLY
Date Received:	
Accepted by:	
DRB #:	
Meeting Date:	

pplicant/Agent Name: Pat Rocca	Company: Signarama Hilton Head City: Hilton Head State: SC Zip: 29926		
failing Address: 1533 Fording Island Rd, Ste 322			
elephone: 843-817-8881 Fax:	E-mail: info@signarama-hhi.com		
oject Name: Goodwill	Project Address: 1016 William Hilton Parkway		
rcel Number [PIN]: R_55201500001530000			
oning District:	Overlay District(s):		
CORRIDOR	R REVIEW, MAJOR		
	DRB) SUBMITTAL REQUIREMENTS		
Division in the second			
Digital Submissions may be accepted via e-mail b	by calling 843-341-4/5/.		
Project Category:			
Concept Approval – Proposed Development Final Approval – Proposed Development			
Final Approval – Froposed Development	× Sign		
Submittal Requirements for <i>All</i> projects:			
jurisdiction of an ARB, the applicant shall s	Notice of Action (if applicable): When a project is within the submit such ARB's written notice of action per LMO Section 16-n to the ARB to meet this requirement is the <u>responsibility of the</u>		
	velopment \$175, Final Approval – Proposed Development \$175, h or check made payable to the Town of Hilton Head Island.		
Additional Submittal Requirements:			
Concept Approval - Proposed Development			
	ty lines, existing topography and the location of trees meeting the .C.2, and if applicable, location of bordering streets, marshes and		
	ees, access, significant topography, wetlands, buffers, setbacks, at may influence design.		
A draft written narrative describing the design reflects the site analysis results.	gn intent of the project, its goals and objectives and how it		
Context photographs of neighboring uses an			
	posed location of new structures, parking areas and landscaping. vations showing architectural character of the proposed es and landscaping.		

Final App A f rev Fin Fin Col A c ele Any	Submittal Requirements: proval – Proposed Development final written narrative describing how the project conforms with the conceptual approval and design view guidelines of Sec. 16-3-106.F.3. tal site development plan meeting the requirements of Appendix D: D-6.F. tal site lighting and landscaping plans meeting the requirements of Appendix D: D-6.H and D-6.I. tal floor plans and elevation drawings (1/8"=1'-0" minimum scale) showing exterior building materials and lors with architectural sections and details to adequately describe the project. Tolor board (11"x17" maximum) containing actual color samples of all exterior finishes, keyed to the evations, and indicating the manufacturer's name and color designation. Ty additional information requested by the Design Review Board at the time of concept approval, such as alle model or color renderings, that the Board finds necessary in order to act on a final application.
Alteration All add As tree	Submittal Requirements: ns/Additions I of the materials required for final approval of proposed development as listed above, plus the following ditional materials. survey (1"=30' minimum scale) of property lines, existing topography and the location of trees meeting the e protection regulations of Sec. 16-6-104.C.2, and if applicable, location of bordering streets, marshes and aches. btographs of existing structure.
Signs x Ac For freesta ★ Sitt and ★ Pro For wall s x Pho	Submittal Requirements: curate color rendering of sign showing dimensions, type of lettering, materials and actual color samples. anding signs: e plan (1"=30" minimum scale) showing location of sign in relation to buildings, parking, existing signs, d property lines. eposed landscaping plan. igns: otograph or drawing of the building depicting the proposed location of the sign. cation, fixture type, and wattage of any proposed lighting.
A representati	olication items must be received by the deadline date in order to be reviewed by the DRB per LMO Appendix D: D-23. ive for each agenda item is strongly encouraged to attend the meeting. recorded private covenants and/or restrictions that are contrary to, conflict with, or prohibit
the propose	ed request? If yes, a copy of the private covenants and/or restrictions must be submitted with ation. YES NO
factual, and Head Island	t of my knowledge, the information on this application and all additional documentation is true complete. I hereby agree to abide by all conditions of any approvals granted by the Town of Hiltond. I understand that such conditions shall apply to the subject property only and are a right or ransferable by sale.
	derstand that in the event of a State of Emergency due to a Disaster, the review and approval times the Land Management Ordinance may be suspended.
SIGNATUR	Jue 09/2020 DATE
J. J. T. T. O. I.	DAIL

Last Revised 01/21/15



1016 WILLIAM HILTON PARKWAY HILTON HEAD ISLAND, SC 29928

BH

01/04/2020



Sherwin Williams Iron Ore 7069 Background Gw Boutique 35.5" Sherwin Williams Dress Blue 9176 · goodwill Logo Clothing • Shoes • Accessories • Décor

Sherwin Williams Classic French Gray 0077 Background

Sherwin Williams Fleur De Sel Text/Logo

Sherwin Williams 7668 March Wind Border

106.5"

Gw Boutique goodwill Clothing • Shoes • Accessories • Décor

Sherwin Williams Classic French Gray 0077 Background

Sherwin Williams Fleur De Sel Text/Logo

Sherwin Williams 7668 March Wind Border

Signarama SIGNARAMA-HHI.COM

35.5"

CUSTOMER: FILE NAME:

START DATE: 09-12-2019 INSTALL DATE: xx-xx-xxxx CONTACT: Goodwill Goodwill_WHPSignage_001-V8.pdf

OPTION: SIGN TYPE:

001-V8 1.5" HDU Panels

ILLUMINATION: N INSTALL ADDRESS: HHI, SC 29928

1016 William Hilton Pkwy

SPECIFICATIONS:

1.5" HDU routed .25" deep (smooth finish)

DESIGNER: DL

Notice: This drawing is an original design created by Signarama HHI Company, and is submitted for use in conjunction with this project only. This drawing cannot be duplicated, altered, or exhibited in any fashion without authorization from Signarama HHI Company. This drawing remains the property of Signarama HHI Company and any unauthorized use or exhibition will result in a design fee.

REQUIRED ELECTRICAL SERVICE TO SIGN LOCATION IS TO BE PROVIDED BY OTHERS

Sherwin Williams

Sherwin Williams Dress Blue 9176 ·


Iron Ore 7069

Background

Logo







Sherwin Williams Classic French Gray 0077 Background Sherwin Williams Gw Boutique Iron Ore 7069 1 Sherwin Williams Dress Blue 9176 Sherwin Williams goodwill Fleur De Sel Clothing • Shoes • Accessories • Décor Text/Logo Sherwin Williams 7668 March Wind Border



25.5"

1533 Fording Island Road, Suite 322 HH, SC 299261 (843) 837-8881

START DATE: CONTACT:

FILE NAME:

09-12-2019 INSTALL DATE: xx-xx-xxxx XXXX CUSTOMER: Goodwill Goodwill_BuildingSignage_002-V7.pdf

OPTION: 002-V7 SIGN TYPE: 1.5" HDU Panels ILLUMINATION: N

INSTALL ADDRESS: HHI, SC 29928 1016 William Hilton Pkwy

SPECIFICATIONS:

1.5" HDU routed .25" deep (smooth finish)


DESIGNER: DL

Notice: This drawing is an original design created by Signarama HH1 Company, and is submitted for use in consunction with this project only. This drawing connont be duplicated, altered, or exhibited in any feshion without authorization from Signaremo Hill Company. This drawing remains the property of Signatuma HHI Company and any unauthorized use or exhibition will result in a design fee.

REQUIRED ELECTRICAL SERVICE TO SIGN LOCATION IS TO RE PROVIDED BY OTHERS









SIGNARAMA-HHI.COM

1533 Fording Island Road, Suite 322 HH, SC 29926 | (843) 837-8881

START DATE: CONTACT:

CUSTOMER:

FILE NAME:

09-12-2019 INSTALL DATE: xx-xx-xxxx XXXX Goodwill Goodwill_RoadsideSignage_004-V9.pdf

OPTION:

004-V9 SIGN TYPE: Monument Signage ILLUMINATION:

INSTALL ADDRESS: HHI, SC 29928 1016 William Hilton Pkwy

SPECIFICATIONS:

2 Routed .75" MDO panels mounted between 4x4 posts fixed on two 4x4 posts capped with a 4x4 post and a 2x4 post with decorative trim

DESIGNER: DL

Notice: This drawing is an original design created by Signoroma HHI Company, and is submitted for use in conjunction with this project only. This drawing compant be duplicated, aftered, or exhibited in any feshion without authorization from Signarama Hill Company. This drawing remains the property of Signaturno HHI Company and any unauthorized use or exhibition will result in a design fee.

REQUIRED ELECTRICAL SERVICE TO SIGN LOCATION IS





DESIGN TEAM/DRB COMMENT SHEET

The comments below are staff recommendations to the Design Review Board (DRB) and do NOT constitute DRB approval or denial.

PROJE	ECT NAME: Goodwill Signage	DRB#: DRB-001196-2020
DATE	: June 15, 2020	
	MMENDATION: Approval	Denial
1.	The background shall be a woodgrain texture rather than smooth finish.	
2.	Delete the border around the address.	
3.	Planter shall be planted with Ophiopogon japonicas, Mondo Grass, 1 gallon con approved by staff.	tainer, 12 inches on center or equivalent to be
4.	Power wash unchanged parts of monument.	

5. Entrance and exit signs shall be painted to match the monument sign.



Town of Hilton Head Island

Community Development Department One Town Center Court

One Town Center Court Hilton Head Island, SC 29928 Phone: 843-341-4757 Fax: 843-842-8908

www.hiltonheadislandsc.gov

FOR OFFICIAL USE ON	ILY
Date Received:	
Accepted by:	
DRB #:	
Meeting Date:	

Applicant/Agent Name: Anne Cyran	Company:Town of Hilton Head Island City: Hilton Head Island State: _SCZip: _29928		
Mailing Address: One Town Center Court			
Telephone: 843-341-4697 Fax:	E-mail:annec@hiltonheadislandsc.gov		
Project Name: Cordillo Tennis Courts	Project Address: 104 Cordillo Parkway		
Parcel Number [PIN]: R_ 552 015 000 0204 0000	Overlay District(s): COR		
	<u> </u>		
CORRIDOR	REVIEW, MAJOR		
DESIGN REVIEW BOARD (DI	RB) SUBMITTAL REQUIREMENTS		
Digital Submissions may be accepted via e-mail by c	calling 843-341-4757.		
Project Category:			
Concept Approval – Proposed Development	Alteration/Addition		
X Final Approval – Proposed Development	Sign		
Submittal Requirements for All projects:			
jurisdiction of an ARB, the applicant shall sub	otice of Action (if applicable): When a project is within the omit such ARB's written notice of action per LMO Section 16-to the ARB to meet this requirement is the <u>responsibility of the</u>		
	opment \$175, Final Approval – Proposed Development \$175, or check made payable to the Town of Hilton Head Island.		
	lines, existing topography and the location of trees meeting the 2, and if applicable, location of bordering streets, marshes and		
	, access, significant topography, wetlands, buffers, setbacks, nay influence design.		
reflects the site analysis results.	intent of the project, its goals and objectives and how it		
	sed location of new structures, parking areas and landscaping. ions showing architectural character of the proposed		

Additional Submittal Requirements: Final Approval – Proposed Development	
review guidelines of Sec. 16-3-106.F.3 X Final site development plan meeting th Final site lighting and landscaping plan	
colors with architectural sections and of X A color board (11"x17" maximum) con elevations, and indicating the manufac N/A Any additional information requested by	details to adequately describe the project. Itaining actual color samples of all exterior finishes, keyed to the
Additional Submittal Requirements: Alterations/Additions	
	approval of proposed development as listed above, plus the following
	roperty lines, existing topography and the location of trees meeting the 5-104.C.2, and if applicable, location of bordering streets, marshes and
Additional Submittal Requirements:	
Signs Accurate color rendering of sign shows	ing dimensions, type of lettering, materials and actual color samples.
For freestanding signs: Site plan (1"=30' minimum scale) show and property lines. Proposed landscaping plan.	wing location of sign in relation to buildings, parking, existing signs,
For wall signs: Photograph or drawing of the building Location, fixture type, and wattage of a	depicting the proposed location of the sign. any proposed lighting.
Note: All application items must be received by the d	leadline date in order to be reviewed by the DRB per LMO Appendix D: D-23.
A representative for each agenda item is strongly en	couraged to attend the meeting.
	or restrictions that are contrary to, conflict with, or prohibit private covenants and/or restrictions must be submitted with
factual, and complete. I hereby agree to abid	ation on this application and all additional documentation is true de by all conditions of any approvals granted by the Town of Hiltor tions shall apply to the subject property only and are a right or
I further understand that in the event of a St set forth in the Land Management Ordinance	tate of Emergency due to a Disaster, the review and approval times may be suspended.
Ame Cyan	June 9, 2020
SIGNATURE	DATE



THE TOWN OF HILTON HEAD ISLAND DESIGN REVIEW BOARD – NOTICE OF ACTION

PROJECT NAME:	Cordillo Tennis Courts Phase 2	PROJECT #: DRB-000991-2020		
PROJECT ADDRESS:	104 Cordillo Parkway			
CATEGORY:	New Development – Conceptual			
ACTION DATE:	May 29, 2020	NOTICE DATE: June 4, 2020		
APPLICANT/AGENT: Anne Cyran, Town of Hilton Head Island One Town Center Court Hilton Head Island, SC 29928 Email: annec@hiltonheadislandsc.gov		and		
On the above meeting date	e your Application received the follow	ving action:		
APPROVED AS S	UBMITTED			
△ APPROVED WIT	H THE SPECIFIC CONDITIONS L	ISTED BELOW		
DENIED				
☐ WITHDRAWN A	Τ THE APPLICANTS REQUEST			
 The conditions described in the attached Exhibit A – Design Team/DRB Comment Sheet shall be addressed in the Final application. 				
UNLESS A DEVELOPMENT 2-103.H) IS APPROVED OR, VREVIEW IS NOT REQUIRED	PLAN (SEE LMO 16-2-103.G) OR SMALL WHERE DEVELOPMENT PLAN REVIEW	NE YEAR FROM THE DATE OF THIS NOTICE RESIDENTIAL DEVELOPMENT (SEE LMO 16- OR SMALL RESIDENTIAL DEVELOPMENT ETED. YOU HAVE THE RIGHT TO APPEAL O 16-2-103-I.4.c.ii.		
PLEASE CONTACT THE CO	MMUNITY DEVELOPMENT DEPARTMI	CONSTITUTE AUTHORITY TO PROCEED. ENT AT 843-341-4757 TO FIND OUT IF OTHER IENT REVIEW AND ZONING, BUILDING, OR		
BY:, Urban Designer				

EXHIBIT A

DESIGN TEAM/DRB COMMENT SHEET

The comments below are staff recommendations to the Design Review Board (DRB) and do NOT constitute DRB approval or denial.

PROJECT NAME: Cordillo Tennis Courts	DRB#: DRB-000991-2020				
DATE: 05/19/2020					
RECOMMENDATION: Approval Approval with Conditions Denial RECOMMENDED CONDITIONS: Approval with Staff comments.					
ARCHITECTURAL DESIGN					
DESIGN GUIDE/LMO CRITERIA	Complies Yes	No	Not Applicable	Comments or Conditions	
Utilizes natural materials and colors				Provide a color board at Final.	
Decorative lighting is limited and low wattage and adds the visual character	to			Any planned site lighting / parking lot lighting shall be approved at Final.	
LANDSCAPE DESIGN					
DESIGN GUIDE/LMO CRITERIA	Complies Yes	No	Not Applicable	Comments or Conditions	
Treats the Landscape as a major element of the project				Provide a landscape plan at Final.	
NATURAL RESOURCE PROTECTION					
DESIGN GUIDE/LMO CRITERIA	Complies Yes	No	Not Applicable	Comments or Conditions	
An effort has been made to preserve existing trees and under story plants		\boxtimes		Provide a tree protection plan at Final.	
Supplemental and replacement trees meet LMO requirements for size, species and number				Planting plan shall include required tree planting if any.	

Cordillo Courts Park

Project Narrative

The Town of Hilton Head Island recently resurfaced the tennis courts at Cordillo Courts Park. Phase 2 of this upgrade to the existing facilities is the construction of a restroom, shelter and storage building to facilitate organized activities at this park.









SITE DEVELOPMENT PLANS

CORDILLO TENNIS COURTS - PHASE 2

TOWN OF HILTON HEAD, SOUTH CAROLINA

- GENERAL NOTES:

 1. BOUNDARY INFORMATION PROVIDED BY AN ASBUILT, TREE AND TOPOGRAPHIC SURVEY OF A PORTION OF \$104 CORDILLO PARKWAY, DATED 66/24/19. BY ATLAS SURVEYING, INC.

 2. TOPOGRAPHIC DATA PROVIDED BY ATLAS SURVEYING, INC, DATED 66/24/19.

 3. APPROXIMATE LOCATION OF CERTAIN EXISTING UNDERGROUND UTILITY LINES AND STRUCTURES ARE SHOWN ON THE PLANS FOR INFORMATION ONLY ADDITIONAL UNDERGROUND LINES OR STRUCTURES MAY EXIST THAT ARE NOT SHOWN. CALL SOUTH CAROLINA 811 AT 811 OR 1-888-721-737 EBITED HIT HE HOURS OF 7:00 AM AND 7:00 PM WONDAY THAT LEPROA TALEST THERE WORKING DAYS BEFORE COMMERCING CONSTRUCTION. REQUEST UNDERGROUND UTILITIES TO BE LOCATED AND MARKED WITHIN AND NEAR THE

- BEFORE COMMENCING CONSTRUCTION, REQUEST UNDERGROUND UTILITIES TO BE LOCATED AND MARKED WITHIN AND NEAR THE CONSTRUCTION STE.

 1. COMPLY WITH "SOUTH CARGUNA UNDERGROUND FACILITY DAMAGE PREVENTION ACT (EFFECTIVE JUNE 7, 2012). MOTIFICATION OF INTENT TO EXCAVATE MAY BE GIVEN BY CALLING THE TOLL FREE NUMBER: 1-800-922-9833.

 1. COMPLY WITH "SOUTH CARGUNA" HE TOLL FREE NUMBER: 1-800-922-9833.

 1. COMPLY WITH "SOUTH CARGUNA" HE TOLL FREE NUMBER: 1-800-927-9833.

 1. CONTROLLENS DAMAGES OR DESTROYCH MARKED TO MARKED THE OF PREVENTIONS, AT NO COST TO THE OWNER, BY A LICENSED SURVEYOR IN THE STATE OF SOUTH CARGUNA" ARESULT OF CONTROLLENG PREVENTIONS, AT NO COST TO THE OWNER, BY A LICENSED SURVEYOR IN THE STATE OF SOUTH CARGUNA" IN THE STATE OF SOUTH CARGUNA" INTENTION OF SOUTH CARGUNA".

 1. OFF-STREET PARKING FOR THE CONTRACTOR'S EMPLOYEES AND AUTHORIZED VISITORS TO THE SITE MUST BE PROVIDED AND MAINTAINED THROUGHOUT CONSTRUCTION.

 1. THE CONTRACTOR'S RESPONDED FOR AUTHORIZED THE TOWNER OF THE TOWNER OF THE CONTRACTOR'S CONSTRUCTION OF PERATORS OR IMPROPER THAN POLICY STEEL DAMAGES TO EMSTRUCT HE PROVIDED AND MARKED THE PROJECT STEEL PROVIDED AND DESTROY OF MARKED THE PROJECT STEEL PROVIDED AND DESTROY OF MARKED THE PROJECT STEEL PROVIDED AND DESTROY OF MARKED THE PROVIDED AND THE PROJECT STEEL PROVIDED AND THE PROPERTY OF CONTRACTOR'S CONSTRUCTION OF PERATORS OR IMPROPER THAN POLICY STEEL PROJECT STEEL PROVIDED AND DESTROY OF MARKED AND THE PROJECT STEEL STEEL PROVIDED AND THE PROJECT STEEL PROVIDED AND THE PROJECT STEEL STEEL PROVIDED AND THE PROJECT STEEL STEEL PROVIDED AND THE PROJECT STEEL PROVIDED AND THE PROJECT STEEL STEEL PROJECT STEEL PROVIDED AND THE PROJECT STEEL STEEL STEEL STEEL PROVIDED AND THE PROJECT STEEL STEEL PROVIDED AND THE PROPER STEEL STEEL PROVIDED AND THE PROJECT STEEL STEEL PROTECT

- WATER AND SEWER LINE CONSTRUCTION:

 1. ALL WATER AND SEWER LINE CONSTRUCTION SHALL CONFORM TO APPLICABLE STATE AND SOUTH ISLAND PUBLIC SERVICE DISTRICT
 AUTHORITY REQUIREMENTS, STANDARDS AND SPECIFICATIONS.

 2. SIPSD WILL BE RESPONSIBLE FOR INSPECTION AND APPROVAL OF ALL WATER AND SEWER SYSTEM CONSTRUCTION AND FOR ACCEPTANCE
 FOR OPERATION AND MAINTERNANCE.

 3. ALL UTILITIES SHOWN ARE APPROXIMENT OF LOCATIONS THE CONTRICTION SHOWN ARE APPROXIMENT OF THE CONTRICTION OF ALL UTILITY OWNERS AND
 EXISTING UTILITIES DUE TO THIS CONSTRUCTION SHALL BE THE RESPONSIBLE FOR NOTIFICATION OF ALL UTILITY OWNERS AND
 EXISTING UTILITIES DUE TO THIS CONSTRUCTION SHALL BE THE RESPONSIBILET OF ANY CONSTRUCTION. ANY DAMAGES TO
 EXISTING UTILITIES DUE TO THIS CONSTRUCTION SHALL BE THE RESPONSIBILITY OF THE CONTINGATOR.

 4. NOTIFY THE PROJECT ENGINEER, IF CONFLICTS WITH EXISTING STRUCTURES REQUIRE THAT PROPOSED UTILITIES BE RELOCATED.

 5. THE CONTRACTOR MUST NOTIFY SIPSD FORTY-EIGHT (48) HOURS PRIOR TO ANY CONSTRUCTION, INSPECTION OR TESTING OF THE WATER
 DISTRIBUTION SYSTEM.

 4. NOTIFY THE PROJECT ENGINEER, IF CONFLICTS WITH EAVISING STRUCTURES SHALL ALL BE IN ACCORDANCE WITH THE REQUIREMENTS
 OF CONTRACTION. THE REAL-PORTH-JASPER WATER AND SEWER LINES SHALL ALL BE IN ACCORDANCE WITH THE REQUIREMENTS.

 5. CONTRACTION. THE PROJECT HAS SHALL BE AND SEWER AUTHORITY TECHNOLAS SPECIFICATIONS.

 5. ENTRALATION OF WATER AND SEWER LINES AND APPURITEMANCES SHALL BE IN ACCORDANCE WITH THE BEAUFORT—ASSER WATER AND
 SEWER AUTHORITY STANDARD CONSTRUCTION DETAILS AND SEPTIMENT AND SEWER, SEPTIMENT AND SEWER AUTHORITY STANDARD CONSTRUCTION DETAILS AND SEPTIMENT AND SEWER, SEPTIMENT AND SEWER AUTHORITY TECHNOLOGICAL PROSPECTION OF SEPTIMENT AND SEWER AUTHORITY STANDARD CONSTRUCTION DETAILS AND SEPTIMENT AND SEWER, SEPTIMENT AND SEWER AUTHORITY STANDARD CONSTRUCTION DETAILS AND SEPTIMENT AND SEWER AUTHORITY STANDARD CONSTRUCTION DETAILS AND SEPTIMENT AND SEWER AUTHORITY STANDARD CONSTRUCTION DETAILS AND SEPTIMENT AND SEWER AUTHORITY STANDARD CONSTRUCTION DE

- . INSTALLATION OF WAITER AND SEWER LINES AND APPLICATIONS.

 SEVER ALTHORITY STANDARD CONSTRUCTION DETAILS AND SPECIFICATIONS.

 SEVER ALTHORITY STANDARD CONSTRUCTION DETAILS AND SPECIFICATIONS.

 SEVER FORCE MAINS.

 ALL WATER MAINS SHALL BE STERRILED AND PRESSURE TESTED IN ACCORDANCE WITH SIPSD SPECIFICATIONS.

 SEVER FORCE MAINS.

 ALL WATER MAINS SHALL BE STERRILED AND PRESSURE TESTED IN ACCORDANCE WITH SIPSD SPECIFICATIONS.

 SEPERATION OF WATER MAINS AND SEWERS:

 A PARALLEL INSTALLATION: LULESS OTHERWISE SPECIFICALLY SHOWN IN A SPECIAL DETAIL ON THE PLANS, INSTALL WATER MAINS AT LESST 10-PT. HORIZONTALLY FROM ANY EXISTING OF PROPOSED SANITARY SEWER OF SANITARY SEWER FORCE MAIN, THE DISTANCE BE SERVED OF SANITARY SEWER FORCE MAIN, THE DISTANCE BE SERVED OF SANITARY SEWER FORCE MAIN, THE DISTANCE BE SERVED OF SANITARY SEWER FORCE MAIN, THE DISTANCE SANITARY SEWER SOR SANITARY SEWER SOR SANITARY SEWER FORCE MAIN TO PROVIDE A MINIMUM VERTICAL SEPARATION OF 18-INCHES BETWEEN THE OUTSIDE SUPERACES OF THE PIPES. THIS SHALL BE THE CASE WHETHER THE WATER LINE BADOVE OR BELOW THE SANITARY SEWER LINE PLACE APILL ELORIST OF DISTANCE WITH SOME SEVER LINE PLACE. A PLUE LEGING OF DISTANCE HAVE BEEN HERE WATER LINE ABOVE OR BELOW THE SANITARY SEWER LINE PLACE APILL ELORIST OF DISTANCE HAVE PLACE ONE FULL ELORIST OF DISTANCE WITH BOTH THE WATER AND THE SEWER LINE AT THE CORSISING WITH BOTH THE WATER LINE SO THAT THE JOINTS ARE AS FAR FROM THE POINT OF CORSISING PAYEMENT AS REQUIRED FOR THE INSTALLATION OF THILTY LINES.

 THE CONTRACTOR SHALL CUT AND PATCH EXISTING PAYEMENT AS REQUIRED FOR THE INSTALLATION OF THILTY LINES.

 THE CONTRACTOR SHALL CUT AND PATCH EXISTING PAYEMENT AS REQUIRED FOR THE INSTALLATION OF THILTY LINES.

 THE CONTRACTOR SHALL CUT AND PATCH EXISTING PAYEMENT AS REQUIRED FOR THE INSTALLATION OF THILTY LINES.

 THE CONTRACTOR SHALL CUT AND PATCH EXISTING PAYEMENT AS REQUIRED FOR THE INSTALLATION OF THILTY LINES.

 THE CONTRACTOR SHALL CUT AND PATCH EXISTING PAYEMENT AS REQUIRED FOR THE INSTALLATION OF THILTY LINES.

- CONTRACT.

 1. A.LL WATER MAINS SHALL BE INSTALLED WITH THIRTY-SIX INCHES (36") MINIMUM COVER (FROM FINISHED GRADE). MAXIMUM DEPTH SHALL BE FIVE FEET (5"). WHERE WATER MAIN KORDSING SHALL BE FOUNTRICTED WITH DUTLIE ISON PIPE, MECHANICAL SION 14" DE-GE BENDS AND MECHANICAL RESTRAINTS.

WORK ON SOUTH CAROLINA DEPARTMENT OF TRANSPORTATION RIGHT-OF-WAY: 1. CONTRACTOR SHALL REVIEW AND COMPLY WITH ALL CONDITIONS AND SPECIAL PROVISIONS CONTAINED IN THE SCHOT ENCROACHMENT

- CONTRACTOR SHALL REVEW AND COMPLY WITH ALL CONDITIONS AND SPECIAL PROVISIONS CUNTAINED IN THE SECULI INJUSTICAL PROCESS.

 2. CONTRACTOR IS RESPONSIBLE FOR SUBMITTING CONSTRUCTION NOTIFICATION FORM (48 HOUR MINIMUM) AND COORDINATION OF ALL WORK WITHIN SCODT RIGHTS—OF—WAY WITH THE LOCAL AND/OR DISTRICT SCOOT FROMEREEMS REPRESENTATION.

 3. CONTRACTOR IS RESPONSIBLE FOR PREPARING AND SUBMITTING A TRAFFIC CONTROL PLAN TO SCOOT FOR APPROVAL MINIMUM 48 HOURS PRICE TO CONDUCTION WORK IN THE RIGHT—OF—WAY ALL TRAFFIC CONTROL PLANS SHALL CONFORM TO CURRENT MUTCO AND CURRENT SCOOT CONTROL PLANS SHALL CONFORM TO CURRENT MUTCO AND CURRENT SCOOT STANDARD SPECIFICATIONS.

 3. ALL SONGACE, PAYEMETY MARKINGS, AND MARKERS SHALL CONFORM TO CURRENT MUTCO CUIDELINES AND CURRENT SCOOT STANDARD SPECIFICATIONS AND DRAWINGS.

 5. ALL PAYMOR AND DRANAGE CONSTRUCTION SHALL CONFORM TO CURRENT SCOOT STANDARD SPECIFICATIONS AND DRAWINGS.

 6. ALL PAYMOR AND DRANAGE CONSTRUCTION SHALL CONFORM TO CURRENT SCOOT STANDARD SPECIFICATIONS AND DRAWINGS.

 7. REMOVAL OF PAYEMETH MARKINGS SHALL CONFORM TO CURRENT SCOOT STANDARD SPECIFICATIONS FOR HIGHWAY CONSTRUCTION SECTION 609.4.1.2.

- TREE PROTECTION-HILTON HEAD ISLAND

 1. ONLY THOSE TREES AFFORDED FOR REGUACIL IN ACCORDANCE WITH THE TOWN OF HILTON HEAD ISLAND LAND MANAGEMENT ORDINANCE
 AND SO DESIGNATED ON THE DRAWNINGS FOR REMOVAL ARE TO BE REMOVED AS PART OF THE SITE CLEARING OPERATIONS. ALL TREES
 NOT DESIGNATED ON THE PLANS FOR REMOVAL MUST BE PRESERVED.

 2. THE CONTRACTOR IS RESPONSIBLE FOR MARKING THE TREES DESIGNATED TO BE PRESERVED AND THOSE TO BE REMOVED IN
 ACCORDANCE WITH THE REQUIREMENTS CONTAINED IN SECTION 16-6-104 OF THE TOWN OF HILTON HEAD ISLAND LAND MANAGEMENT

- 2. THE CONTRACTOR IS RESPONSIBLE FOR MARKING THE TREES DESIGNATED TO BE PRESERVED AND THOSE TO BE REMOVED.

 ACCORDANCE WITH THE REQUIREMENTS CONTRINED IN SECTION 16—6—104 OF THE TOWN OF HILTON HEAD ISLAND LAND MANAGEMENT

 3. PRIOR TO COMMENSION ANY CLEARING OR CONSTRUCTION OPERATIONS ON THE SITE, THE CONTRACTOR SHALL ERROR TIREE PROTECTION

 BARRIERS AROUND EACH TREE OR GROUP OF TREES DESIGNATIVE FOR PRESENTION IN ACCORDANCE WITH THE DETAILS ON THE PLANS

 AND THE REQUIREMENTS CONTAINED IN SECTION 16—6—404 OF THE TOWN OF HILTON HEAD ISLAND LAND MANAGEMENT GORDANCE.

 4. A TREE PROTECTION ZONE SHALL BE STRAIGHSEED IN ACCORDANCE WITH THE PROVISIONS CONTAINED IN SECTION 16—6—404 OF THE

 TREE PROTECTION ZONE SHALL BE THE TREE DIRPLINE PLUS 1 FOOT. THE SIZE OR CONFIGURATION OF THE TREE PROTECTION ZONE

 MAY BE ADJUSTED AT THE DISCRETION OF THE TOWN OF HILTON HEAD ISLAND LAND PLANNING DEPARMENT DIRECTION ZONE.

 THE REPORT OF THE TREE PROTECTION ZONE MUST REMAIN OPEN AND UNPAINED. ON CHANGE OF GRADE WILL BE ALLOWED WITHIN THE

 THEE PROTECTION ZONE, ANY ACTIVITY WITHIN THE TREE PROTECTION ZONE SUSSIBLED TO APPROVAL BY THE OWN OF HILTON HEAD ISLAND

 THE PROTECTION ZONE, ANY ACTIVITY WITHIN THE TREE PROTECTION ZONE SUSSIBLED TO APPROVAL BY THE OWN OF HILTON HEAD

 THE PROTECTION ZONE, ANY ACTIVITY WITHIN THE TREE PROTECTION ZONE SUSSIBLED TO APPROVAL BY THE OWN OF HILTON HEAD

 A PLACEMENT OR STORAGE OF ANY SOIL, DEBRIS, OILS, FUEL, PAINTS, BUILDING MATERIALS OR ANY OTHER MATERIALS.

- . HING FOR UTILITIES ILLIY LINES MUST PASS THRU THE TREE PROTECTION ZONE, THEY SHALL BE INSTALLED BY HORIZONTAL BORING BENEATH THE
- E. TERNCHING FOR UTILITIES.

 WHERE UTILITY LINES MUST PASS THRU THE TREE PROTECTION ZONE, THEY SHALL BE INSTALLED BY HORIZONIAL BURING BENCART IT.

 ROUTS OF THE TREE.

 WHERE IT IS NOTE: HILLION HEAD ISLAND COURPEUT TO PASS WITHIN THE TREE PROTECTION ZONE, APPROVAL MUST BE OBTAINED.

 WHERE IT IS NOTE: HILLION HEAD ISLAND PLANNING DEPARTMENT DIRECTORS. SPECIAL MEASURES WILL BE REQUIRED TO PROTECT THE

 ROOTS FROM EXCESSIVE COMPACTION.

 RIE CONTRACTOR IS RESPONSIBLE FOR CORDINATING A STAKING INSPECTION WITH THE TOWN OF HILTON HEAD ISLAND PRIOR TO

 CLEARING. THE FOLLOWING MUST BE COMPLETED BEFORE THE INSPECTION:

 A ALL BUILDING EDGES, SIDEMALS, PAVED AREAS AND UTILITY LINES STAKED.

 B. TREE PROTECTION BARRIERS INSTALLED.

 C. TREES TO BE PRESSENCE MARKED WITH BLUE FLAGGING AND THOSE TO BE REMOVED MARKED WITH RED FLAGGING.

 D. ALL SILT FENCE INSTALLED PER THE APPROVED PLAN.

- SITE GRADING AND DRAINAGE:

 1. ALL UTILITIES SHOWN ARE APPROXIMATE LOCATIONS. THE CONTRACTOR SHALL BE RESPONSIBLE FOR PROVIDING 72—HOUR NOTICE TO ALL RESPECTIVE UTILITY COMPANIES FOR FIELD VERIFICATION OF EXISTING UTILITIES PRIOR TO CONSTRUCTION. ANY DAMAGES TO EXISTING UTILITIES DUE TO THIS CONSTRUCTION SHALL BE THE RESPONSIBILITY OF THE CONTRACTOR. SEQUENCING AND CONSTRUCTION TECHNIQUES SHOWN CONTROL OF STORM WATER DEPOSITION OF STORM SEWERS, PONDING IN TRAFFIC AREAS OR RISING OF WATER LEVELS WHICH WOULD ENTER THE CONTRACTOR OF STORM SEWERS, PONDING IN TRAFFIC AREAS OR RISING OF WATER LEVELS WHICH WOULD ENTER SHOWN OF STORM AND CONSTRUCTION OF STORM SEWERS, PONDING IN TRAFFIC AREAS OR RISING OF WATER LEVELS WHICH WOULD ENTER SHOWN IN THE DEPOSITION OF STORM THE OFFICE AND CONTRACTOR.

 5. FULL WINDOW OF STREET AND ROAD RIGHTS—OF—WAY WIND THE CLEARED AND GRADED AS SHOWN IN THE DEPOSITION OF THE PROJECT'S GEOTECHNICAL REPORT. ALL EXCANATION SHALL BE OR RIGHTS WERE AND STRUCTURED IN THE PROJECT SHALL BE ALL UTILITY PIPE LINES, CONDUITS AND SLEENES UNDER PAYED AREAS MUST BE IN PLACE PRIOR TO COMPACION.

 5. ALL UTILITY PIPE LINES, CONDUITS AND SLEENES UNDER PAYED AREAS WIST BE IN PLACE PRIOR TO COMPACION.

 6. FINES GRADING SHALL INCLUDE THE PLACEBENT OF TOPSOIL OVER ALL UMPAYED AREAS NOT OCCUPIED BY BUILDINGS OR STRUCTURES AND FINE GRADING AROUND SULDINGS, ADJACENT TO WALKS, CURBS, GUTTERS AND STRUCTURES TO ASSURE POSITIVE DRAINAGE.

- SCHEC/OCRM SEDIMENT AND EROSION CONTROL STANDARD NOTES (REVISED DEC-2012):

 1. IF NECESSARY, SLOPES, WHICH EXCEED EIGHT (8) VERTICAL FEET SHOULD BE STABILIZED WITH SYNTHETIC OR VEGETATIVE MATS, IN ADDITION TO HYDROSEDIMEN, IT MAY BE INCESSARY TO INSTALL TEMPORARY SLOPE DRAINS DURING CONSTRUCTION. TEMPORARY BERMS MAY BE NEEDED UNTIL THE SLOPE IS BROUGHT TO GRADE.

 2. STABILIZATION MESSURES SHALL BE INITIATED AS SOON AS PRACTICABLE IN PORTIONS OF THE SITE WHERE CONSTRUCTION ACTIVITIES HAVE TEMPORARILY OR PERMANENTLY CEASED, BUT IN NO CASE MORE THAN FOURTEEN (14) DAYS AFTER WORK HAS CEASED, EXCEPT AS STATED BELOW.

- THE SLOPE IS BROUGHT TO GRADE.

 2. STABILIZATION MEASURES SHALL BE INITIATED AS SOON AS PRACTICABLE IN PORTIONS OF THE SITE WHERE CONSTRUCTION ACTIVITIES HAVE TEMPORARILY OR PERMANENTLY CEASED, EXCEPT AS STATED BELLOW.

 A. ME HINTRED AS SOON AS PRACTICABLE.

 B. WHERE CONSTRUCTION OF THE 11TH LOW 1 PRECLUDED BY SNOW COVER OR FROZEN GROUND CONDITIONS STABILIZATION MEASURES MUST WE INITIATED AS SOON AS PRACTICABLE.

 B. WHERE CONSTRUCTION ACTIVITY ON A PORTION OF THE SITE IS TEMPORARILY CEASED, AND EARTH-DISTURBING ACTIVITIES MULL BE RESUMED WITHIN 14 DAYS, TEMPORARY STABILIZATION MEASURES DO NOT HAVE TO BE INITIATED ON THAT PORTION OF THE SITE.

 ALL SEDMENT AND EROSION CONTROL DEVICES, SHALL BE INSPECTED ONCE EVERY CALEDADR WEEK; I PERRODIO SPECTOR OR OTHER INFORMATION INDOCRIES THAT A BUP HAS BEEN INDEPROPRIATELY, OR INCORRECTLY INSTALLED, THE PERMITTEE MUST ADDRESS THE MECESSARY WITHIN 14 DAYS, TEMPORARY STABILIZATION MEASURES SHALL BE INSPECTED ONCE EVERY CALEDADR WEEK; I PERRODIO RITHOUGH OF THE SITE.

 ALL SEDMENT SECONDAL THE THOR OF A DAY ARE RECOMMENDED, IF WASTED, TO CONTROL OSL EROSION DURITURY CONSTRUCTION, ALL DISTURBED AREAS SHALL BE CLEANED, GRADED, AND STABILIZED WITH GRASSING IMMEDIATELY AFTER THE UTILITY INSTALLATION, FILL COVER, AND TEMPORARY SEEDING AT THE ROY OF EACH OF ANY ARE RECOMMENDED. IF WASTED SHOULD BE FILLERED TO REMOVE SEDMENT BEFORE BEING PUMPLED BACK INTO ANY WATERS OF THE STATE.

 CONSTRUCTION ACTIVITIES AND ALL DISTURBED AREAS HAVE SEED STABILIZED. ADDITIONAL CONTROL DEVICES WE REQUIRED DURING CONSTRUCTION MICHIGAN STABILE FOR THE STABILL STABILIZATION OF THE STATE.

 CONSTRUCTION MICHIGAN SECONDAL PROPERTY OWNERS SHALL BE REMOVED ONCE CONSTRUCTION MICHIGAN BE AND ALL DISTURBED AREAS HAVE BEEN STABILIZED. ADDITIONAL CONTROL DEVICES WE REQUIRED DURING CONSTRUCTION MICHIGAN SECONDAL PROPERTY OWNERS SHALL BE REMOVED ONCE CONSTRUCTION MICHIGAN SECONDAL PROPERTY OWNERS SHALL FOLLOW THESE FLAND DURING CONSTRUCTION TO PROTECT WORK AREAS FROM UPSIGNED CONSTRUCTION DEDICES SHALL BE REMOVED ON

- FINAL STABILIZATION IS REACHED.

 KINITAE STABILIZATION MEASURES ON ANY EXPOSED STEEP SLOPE (3H:1V OR GREATER) WHERE LAND—DISTURBING ACTIVITIES HAVE PERMANENTLY OR TEMPORARILY CEASED, AND WILL NOT RESUME FOR A PERIOD OF 7 CALENDAR DAYS.

 NINIMIZE SOIL COMPACTION AND, UNLESS INFESSIBLE, PRESERVE TOPSOIL.

 MINIMIZE THE DISCHARGE OF POLLUTANTS FROM EQUIPMENT AND VEHICLE WASHING, WHEEL WASH WATER, AND OTHER WASH WATERS. WASH

 WATERS, MUST BE TREATED IN A SEDIMENT BASIN OR ALTERNATIVE CONTROL THAT PROVIDES EQUIPMENT OR BETTER TREATMENT PRIOR TO
- DISCHARGE.

 MINIMIZE THE DISCHARGE OF POLLUTANTS FROM DEWATERING OF TRENCHES AND EXCAVATED AREAS. THESE DISCHARGES ARE TO BE ROUTED THROUGH APPROPRIATE BMPS (SEDIMENT BASIN, FILTER BAG, ETC.). THE FOLLOWING DISCHARGES FROM SITES ARE PROHIBITED:

 A. WASTEWATER FROM WISHOUT OF CONGRETE, UNLESS MANAGED BY AN APPROPRIATE CONTROL.

 B. WASTEWATER FROM WISHOUT AND CLEANOUT OF STUCCO, PAINT, FORM RELEASE OILS, CURING COMPOUNDS AND OTHER CONSTRUCTION.

- B. WASTEWATER FROM WASHOUT AND CLESHOUT OF STUCCU, PAINT, HOM RELEASE DILS, CURRING CUMPUTONIS AND UTHER CURSTRUCTION

 MARKEN, S. OR OTHER POLILITAINS USED IN VEHICLE AND EQUIPMENT OPERATION AND MAINTENANCE.

 D. SCHELS, OR SOLVENTS USED IN VEHICLE AND EQUIPMENT WASHING.

 TO RESOLVENTS USED IN VEHICLE AND EQUIPMENT WASHING.

 TO AFTER CONSTRUCTION ACTIVITIES BEEDIN, INSPECTIONS MUST BE CONDUCTED AT A MINIMUM OF AT LEAST ONCE EVERY CALENDAR WEEK AND MUST BE CONDUCTED UNTIL FINAL STABILIZATION IS REACHED ON ALL AREAS OF THE CONSTRUCTION SITE.

 BIF EXISTING BMPS INEED TO BE MODIFIED ON IF ADDITIONAL BMPS ARE NECESSARY TO COMPLY WITH THE REQUIREMENTS OF THIS PERMIT AND/OR SC'S WATER QUALITY STANDARDS, IMPLEMENTATION MUST BE COMPLETED BEFORE THE NEXT STORM EVENT IS IMPRACILCABLE, IT BE STANDARD WITH A WASTER OF THE ACT STORM EVENT IS IMPRACILCABLE, THE STIANTON MUST BE DECOMENTED THE SWIPP AND ALTERNATIVE BMPS MUST BE MIRPLEMENTED AS SOON AS REASONARLY POSSIBLE TRAILING MUST BE DECOMENTED THE SWIPP PRIOR TO THE MAPLEMENTATION OF CONSTRUCTION AND AND ADDITIONAL PROPERTY OF THE STANDARD OF CONSTRUCTION AND ADDITIONAL PROPERTY OF THE MAPLEMENT OF CONSTRUCTION AND ADDITIONAL PROPERTY OF THE MAPLEMENT OF CONSTRUCTION AND ADDITIONAL PROPERTY OF THE MAPLEMENT OF CONSTRUCTION ACTIVITIES. FOR NON-LINEAR PROJECTS THAT DISTURB 10 ACRES OR MORE THIS CONFERENCE MUST BE HELD ON-SITE UNLESS THE DEPARTMENT HAS APPROVED OTHERWISE.

- DRY UTILITY CONDUITS FOR ELECTRIC, TELEPHONE AND CABLE TY:

 1. ALL DRY UTILITY CONDUIT ENDS SHALL BE CAPRED AND MARKED WITH A STEEL REBAR STAKE IMBEDDED ONE (1) FOOT BELOW GROUND SURFACE.

 3. MANTAIN MINIMUM 12" VERTICAL CLEARANCE WHEN CROSSING WATER, SEWER, AND STORM DRAIN LINES.

 3. MANTAIN MINIMUM 12" VERTICAL CLEARANCE WHEN PRAILELING WATER, SEWER, AND STORM DRAIN LINES.

 5. EXTEND CONDUIT BEYOND PAYEMENT, CURB, AND SIDEWALKS.

 6. THE CONTRACTOR SHALL BE RESPONSIBLE FOR COORDINATION OF THE INSTALLATION OF ALL UTILITY SERVICE CONNECTIONS. REFER TO APPROVED BUILDING PLANS FOR THE EXACT LOCATION OF ALL SERVICE CONNECTIONS. THE CONTRACTOR MUST INSTALL ALL CONDUITS, AS SHOWN ON THE BUILDING PLANS FOR THE EXACT LOCATION OF ALL UTILITY SERVICE CONNECTIONS. THE CONTRACTOR SHALL ALL CONDUITS, AS SHOWN ON THE ALL APPLICABLE COORS AND REQULATIONS WITH REGARDS TO THE INSTALLATION OF UTILITIES AND CONDUIT.

 7. LOCATIONS SHOWN ON THE PLANS FOR PROPOSED DRY UTILITY CONDUITS ARE APPROXIMATE ONLY. ALL DIMENSIONING AND STAKING SHOULD BE BASED ON ECONOMICAL AND PRACTICAL CONSTRUCTION. THE CONTRACTOR SHALL BE REPORDINATION WITH THE RESPECTIVE UTILITY REPRESENTATIVE. THE CONTRACTOR SHALL BE RESPONSIBLE FOR COORDINATION WITH THE RESPECTIVE UTILITY REPRESENTATIVE. THE CONTRACTOR SHALL BE RESPONSIBLE FOR COORDINATON WITH THE RESPECTIVE UTILITY REPRESENTATIVE. THE CONTRACTOR SHALL BE RESPONSIBLE FOR COMPILANCE WITH A PURICABLE COORS EQUILIBRIES.

- SITE CLEARING AND DEMOLITION:

 1. NO CLEARING SHALL OCCUR WITHIN DESIGNATED BUFFER ZONES, TREE PROTECTION ZONES, OUTSIDE OF THE PROPERTY LINES OR BECOND THE CLEARING MINIS UNLESS OTHERWISE SPECIFICALLY SHOWN ON THE PLANS.

 2. ONLY PHOST RESE DESIGNATED ON THE DRAWNS. FOR REMOVAL ARE TO BE REMOVED AS PART OF THE SITE CLEARING OPERATIONS.

 2. ONLY PHOST RESE DESIGNATED ON THE DRAWNS. FOR REMOVAL ARE TO BE REMOVED AS PART OF THE SITE CLEARING OPERATIONS.

 2. COMMENCING ANY CLEARING, DEMOLITION, OF CONSTRUCTION WORK ON THE PROJECT.

 4. EXERCISE CAUTION DURING CLEARING OPERATIONS TO AVOID FELLING TREES INTO DESIGNATED TREE PROTECTION ZONES.

 5. NO BURNING WILL BE ALLOWED WITHIN SO PETEL OF A TREE PROTECTION ZONE OR TREE DRIP LINE. CONTRACTOR SHALL COORDINATE ARY BURNING OPERATIONS WITH LOCAL JURISDICTION AND FIRE DEPARTMENTS.

843-208-5512 1 COOPERATIVE WAY, HARDEEVILLE, SC 29927 800-251-7234 PO BOX 100255 COLUMBIA, SC 29202 843-785-6224 PO BOX 5148, HILTON HEAD, SC 29938 SOUTH ISLAND PSD HARGRAY COMMUNICATIONS TIME WARNER CABLE CENTURY LINK SANTEE COOPER

PERMIT PERMIT # SOUTH ISLAND PSD

DESIGN TEAM LAND SURVEYOR: ATLAS SURVEYING, INC 843.645.9277

843-815-1675 PO BOX 3380, BLUFFTON, SC 29910 843-913-7940 11 OFFICE PARK ROAD, HILTON HEAD, SC 29928

PROJECT INFORMATION

DEVELOPER:	PROPERTY OWNER:	
TOWN OF HILTON HEAD ISLAND	TOWN OF HILTON HEAD ISLAND	
1 TOWN CENTER COURT	1 TOWN CENTER COURT	
HILTON HEAD ISLAND, SC 29928	HILTON HEAD ISLAND, SC 29928	

SOURCE OF TITLE: BEAUFORT COUNTY REGISTER OF DEEDS, DEED BOOK 1630 PAGE 1978

PROJECT STREET ADDRESS:

LATITUDE / LONGITUDE:

DEVELOPMENT PERMIT JURISDICTION:

VERTICAL CONTROL DATUM:

SITE AREA: TOTAL: 1.473 ACRES DISTURBED: 0.125 ACRES REQUIRED SETBACKS:
REAR: 25 FEET
SIDE: 25 FEET

BUILDING HEIGHT: SURFACE COVERAGE:

ISSUED EXPIRES

PARKING SUMMARY:
PARKING USE TYPES
COMMUNITY SERVICE USAGE
EXISTING PARKING:
TOTAL = 6 SPACES
PARKING PROVIDED:
TOTAL = 6 SPACES
ACCESSIBLE PARKING REQUIRED: 1 SPACE
ACCESSIBLE PARKING PROVIDED: 1 SPACE
ACCESSIBLE PARKING PROVIDED: 1 SPACE

SCHEDULE OF DRAWINGS

DESCRIPTION

SITE

COVER SHEET & CONSTRUCTION NOTES

CLEARING, DEMOLITION & FROSION CONTROL PLANS

EXISTING CONDITIONS PLANS

SITE LAYOUT & PAVING PLANS

RELEASED FOR PERMITTING

CONSTRUCTION DETAILS

VICINITY MAP (NOT TO SCALE)

	RELEASE SCHEDULE	
RELEASE NO.	DESCRIPTION	DATE

SEQUENCE OF CONSTRUCTION ACTIVITIES ESTIMATED START DATE: 6-1-2020 ESTIMATED COMPLETION DATE: 8-31-2020 ITEMS MUST OCCUR IN THE ORDER LISTED; ITEMS CANNOT OCCUR CONCURRENTLY UNLESS SPECIFICALLY NOTED. PHASE: 1: (INDEX COVERAGE FROM DHEC.).

1. RECEIVE NPGES COVERAGE FROM DHEC.
1. HOLD PRE-CONSTRUCTION MEETING. OR OCRM OFFICE 48 HOURS PRIOR TO BEGINNING LAND-DISTURBING ACTIVITIES.
4. INSTALLATION OF CONSTRUCTION ENTRACE.
5. CLEARING & GRUBBING ONLY AS NECESSARY FOR INSTALLATION OF PERIMETER CONTROLS.
6. INSTALLATION OF PERIMETER CONTROLS (E.G. SILT FENCE).

SHEET NO.

C001

C101

C201

C301

- PHASES. 2. & 3: (INTERMEDIATE & FINAL)
 8. CLEARING & GRUBBING OF SITE OR DEMOLITION (SEDIMENT & EROSION CONTROL MEASURES FOR THESE AREAS MUST ALREADY BE INSTALLED).

- PHSSS 2.8.3. UNITEMBLANCE & CIRCUL.

 B. CLEARING & GNUBBING OF SITE OR DEMOLITION (SEDIMENT & EROSION CONTROL MEASURES FOR THESE AREAS MUST ALREADY BE INSTALLED.

 10. INSTALLATION OF STORM DRAIN SYSTEM AND PLACEMENT OF INLET PROTECTION AS EACH INLET IS INSTALLED.

 11. INSTALLA LE REQUIRED UTILITIES AND CURBING.

 12. FINE GRADING, PAVING, ETC.

 13. PLACE DISSOL & ESTABLISH FINEN CRADES.

 14. PLACE DISSOL & ESTABLISH FINEN CRADES.

 15. PLACE DISSOL & ESTABLISH FINEN CRADES.

 16. NISTALL PERMANENT SECINC.

 16. FLUSH ANY SEDIMENT FROM STORM SEWER PIPES AND INLETS.

 17. REMOVAL OF TEMPORARY SEDIMENT & EROSION CONTROL MEASURES AFTER ENTIRE AREA DRAINING TO THE STRUCTURE IS INALLY STRUCTURE IN THE PROJECT OWNER / OPERATOR HAVE THE SWPPP PREPARER OR STRUCTURE IS INALLY STRUCTURE IS INALLY STRUCTURE IN THE STRUCTURE IS INALLY STRUCTURE IN THE STRUCTURE IS INALLY STRUCTURE IN THE STRUCTURE IN THE STRUCTURE IS INALLY STRUCTURE IN THE STRUCTURE IN THE STRUCTURE IN THE STRUCTURE IS INALLY STRUCTURE IN THE STRUCTURE I

- NOTE: PERFORM WEEKLY SITE INSPECTIONS DURING LAND DISTURBING ACTIVITIES AND MAKE RECOMMENDATIONS FOR ADDITIONAL BMPs OR MAINTENANCE OF EXISTING BMPs
 NOTE: ALL PUMPED DEWATERING SHALL BE PERFORMED USING AN APPROPRIATELY SIZED PUMPED WATER FILTER BAG.


SCDHEC-OCRM CERTIFICATION:

HAVE PLACED MY SIGNATURE AND SEAL ON THE DESIGN DOCUMENTS SUBMITTED SIGNIFYING THAT I ACCEPT RESPONSIBILITY FOR THE DESIGN OF THE SYSTEM. FURTHER, I CERTIFY TO THE BEST OF MY KNOWLEDGE AND BELIEF THAT THE DESIGN IS CONSISTENT WITH THE REQUIREMENTS OF TILE 48, CHAPTER 14 OF THE COOD OF LAWS OF SC, 195 A SMENDED, PURSUANT TO REGULATION 72-300 ET SEQ. (IF APPLICABLE), AND IN ACCORDANCE WITH THE TERMS AND CONDITIONS OF SCRIOOOOD.



Gall 811 before you dig.

Know what's below.









4-23-2020

NOTES

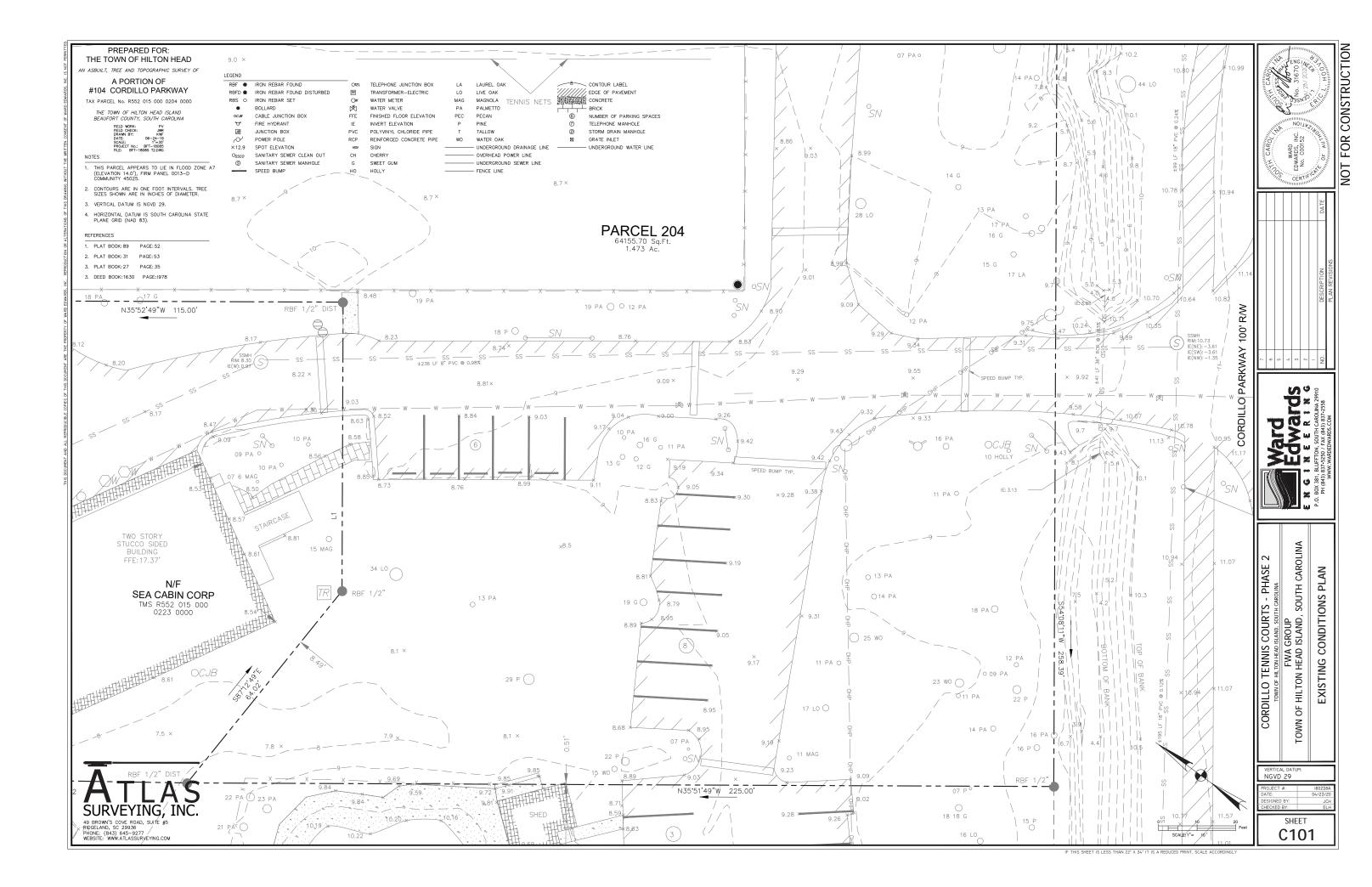
l۵ & CONSTRUCTION SOUTH COURTS SHEET

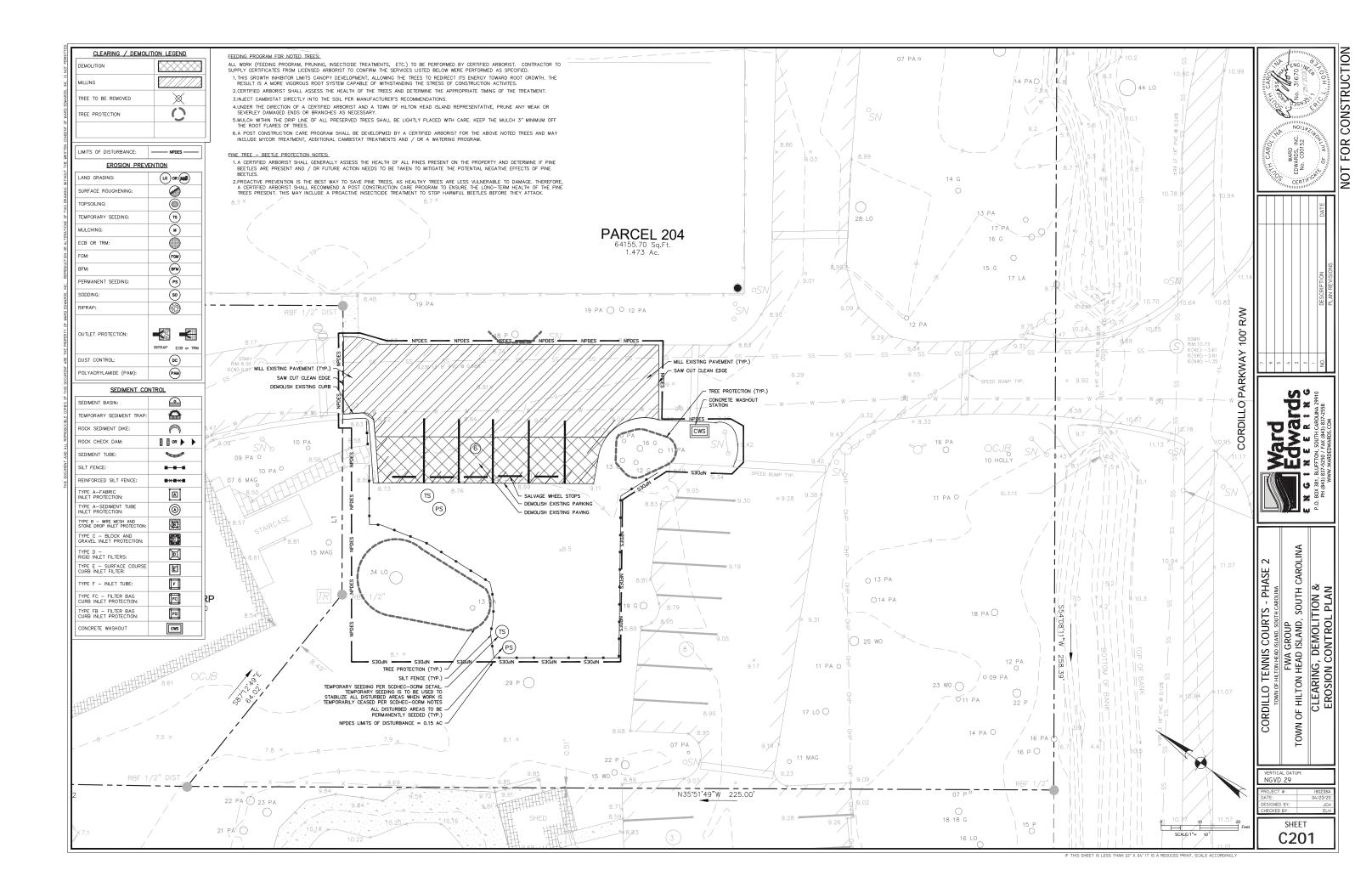
TENNIS OF

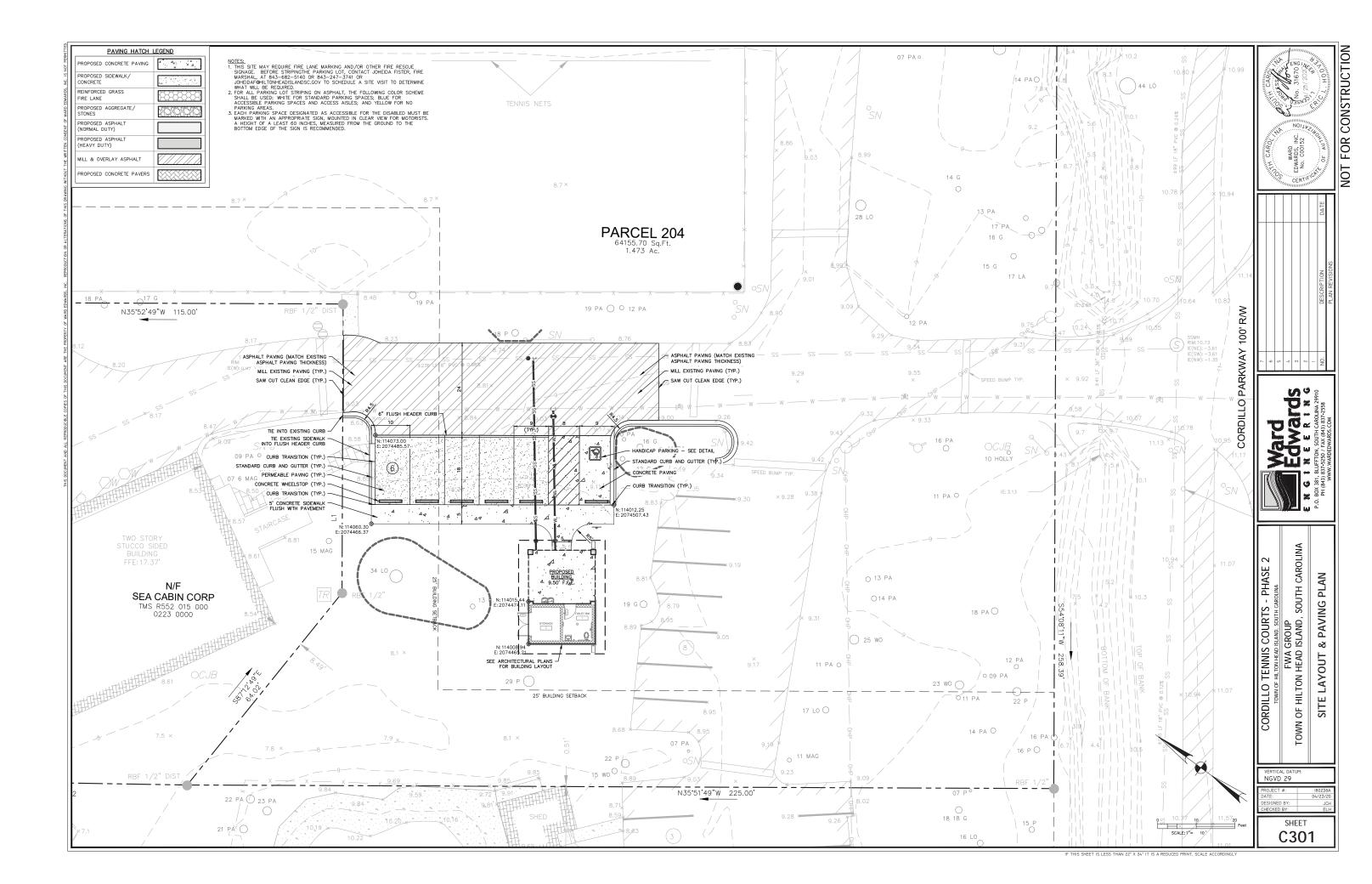
COVER 3

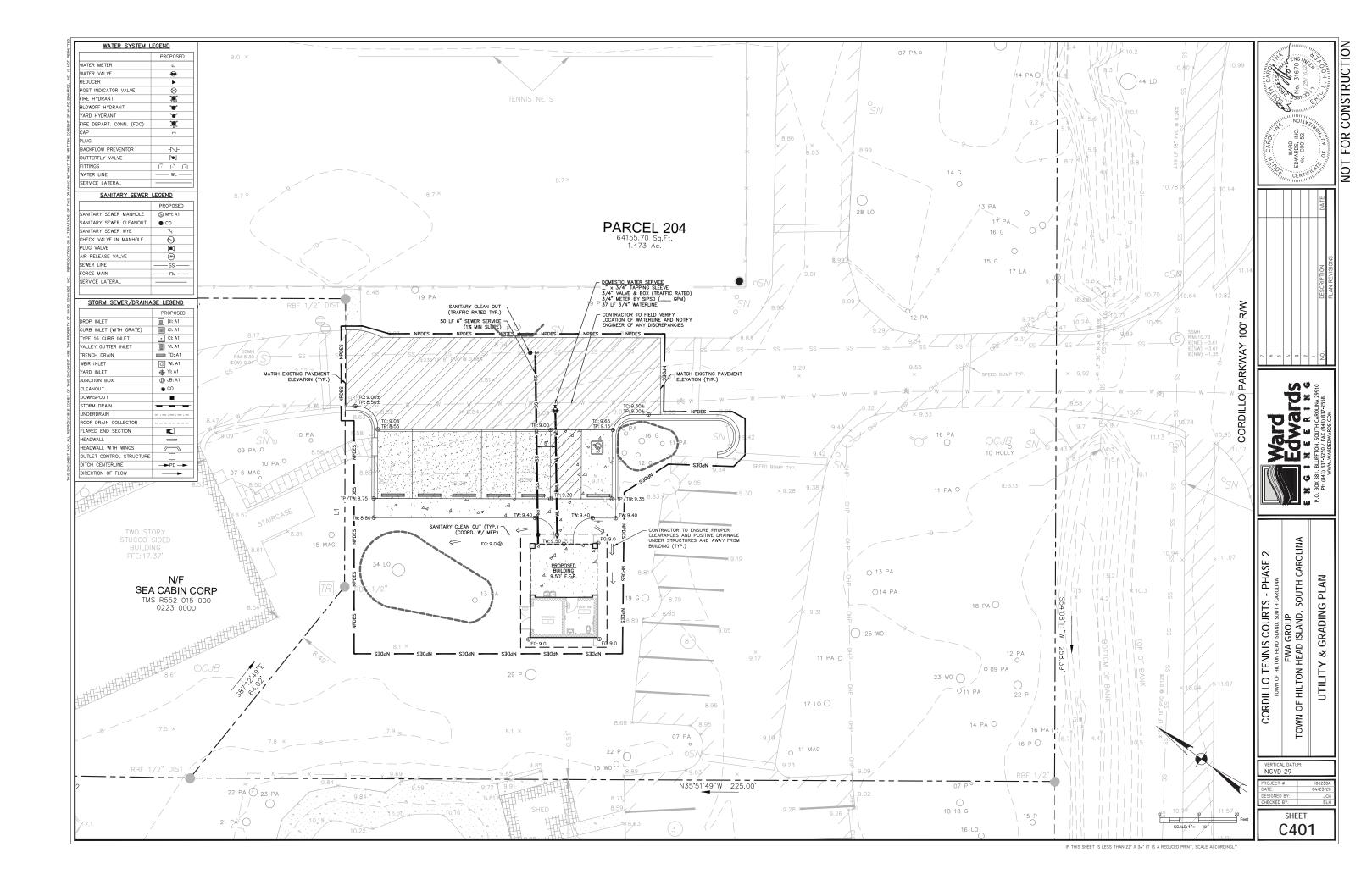
NGVD 29


SHEET C001











CONSTRUCTION

FOR

WARD EDWARDS, INC. No. C00152

CERTIF 1C

S

Vard dwards

SOUTH

HILTON

OF

CONTRUCTION DETAILS

2

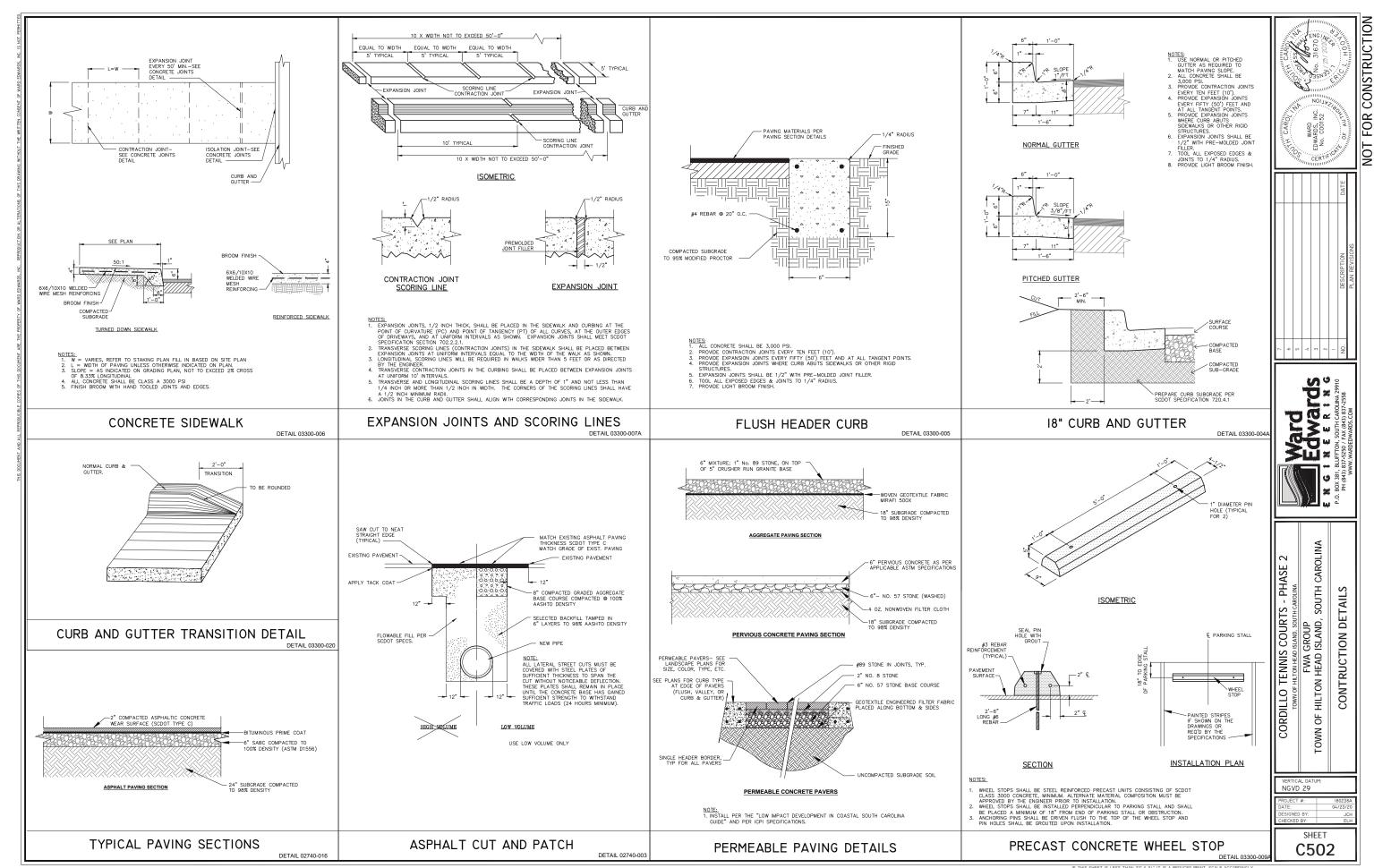
COURTS

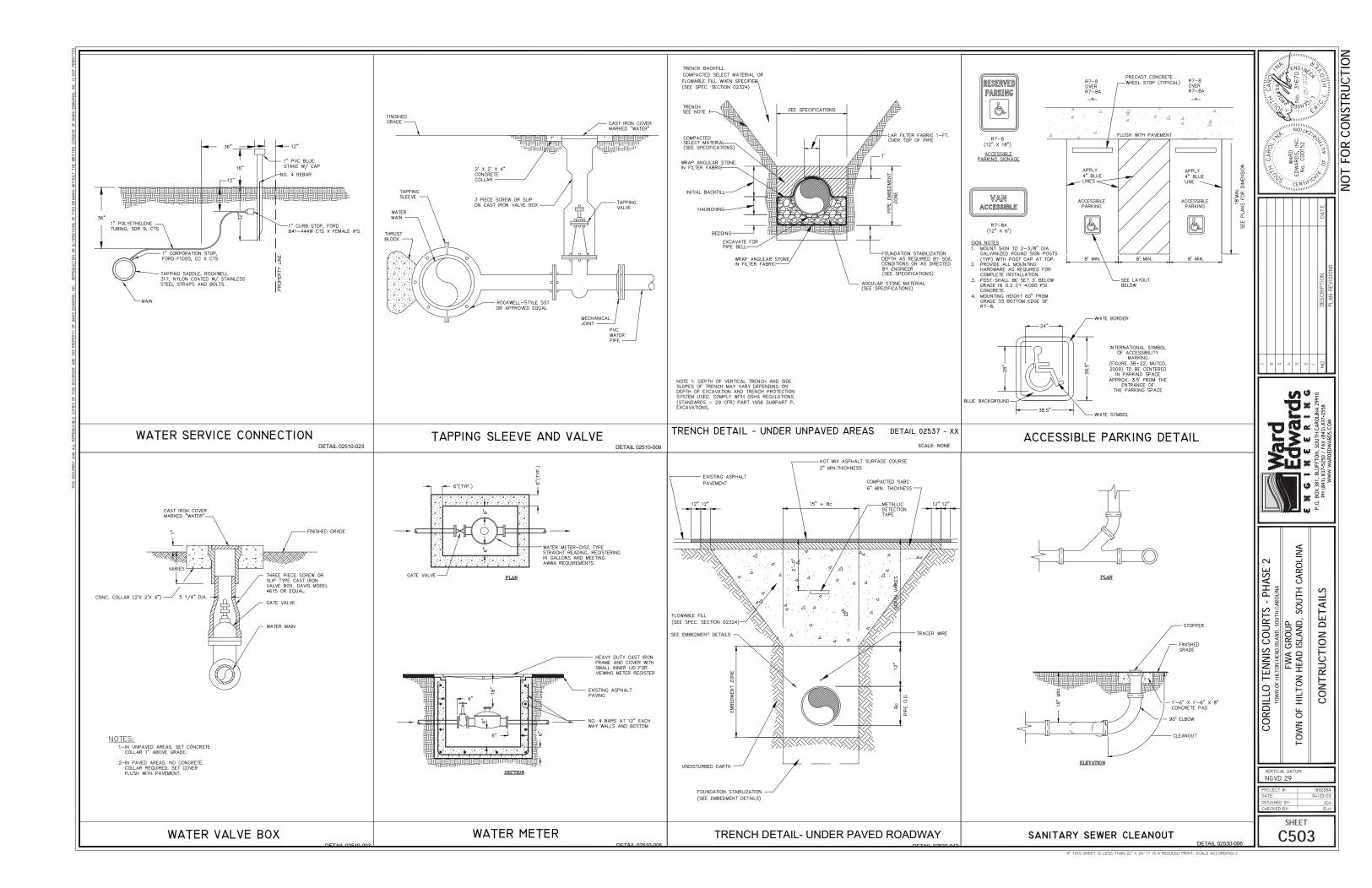
CORDILLO

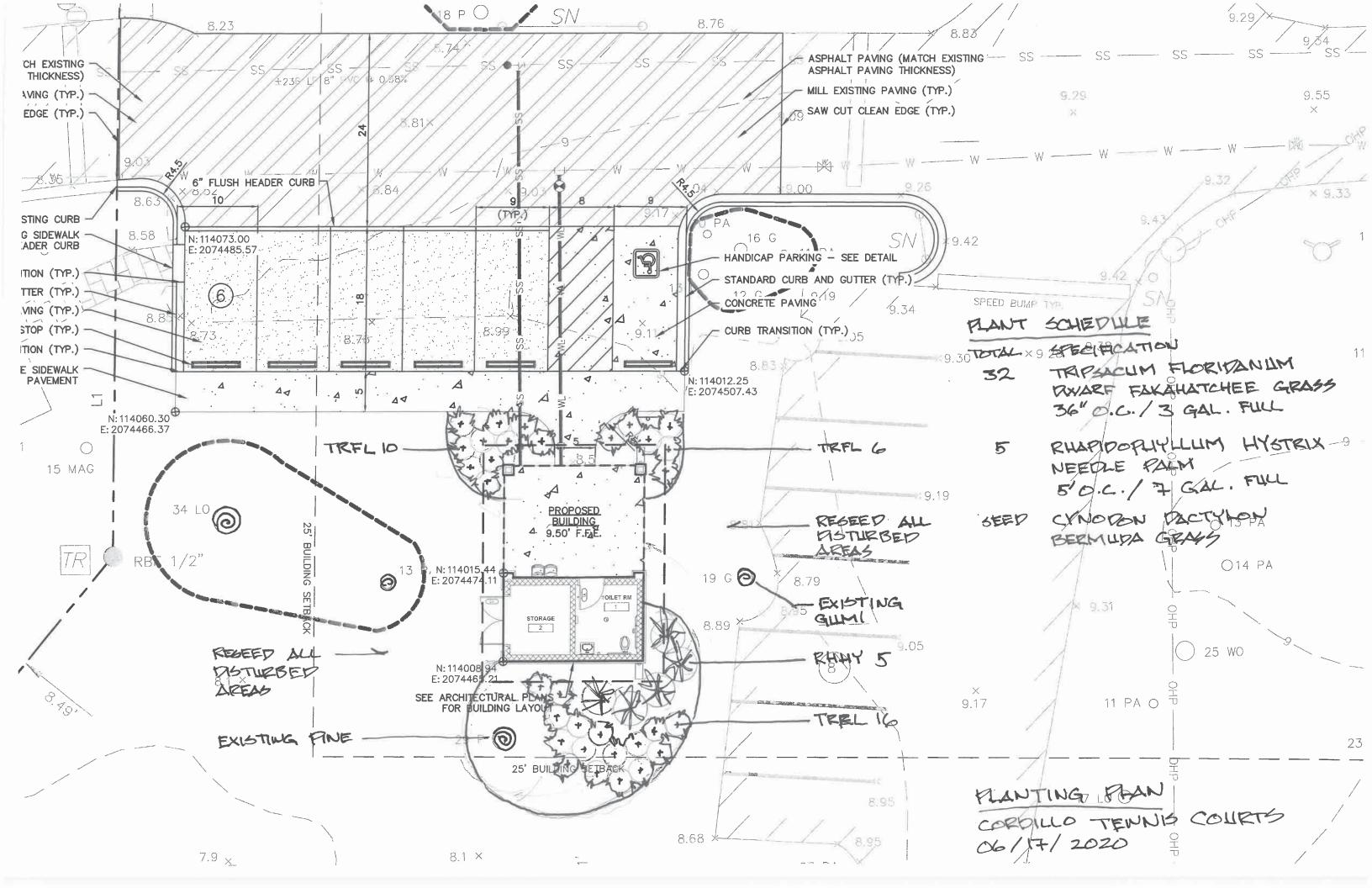
NGVD 29

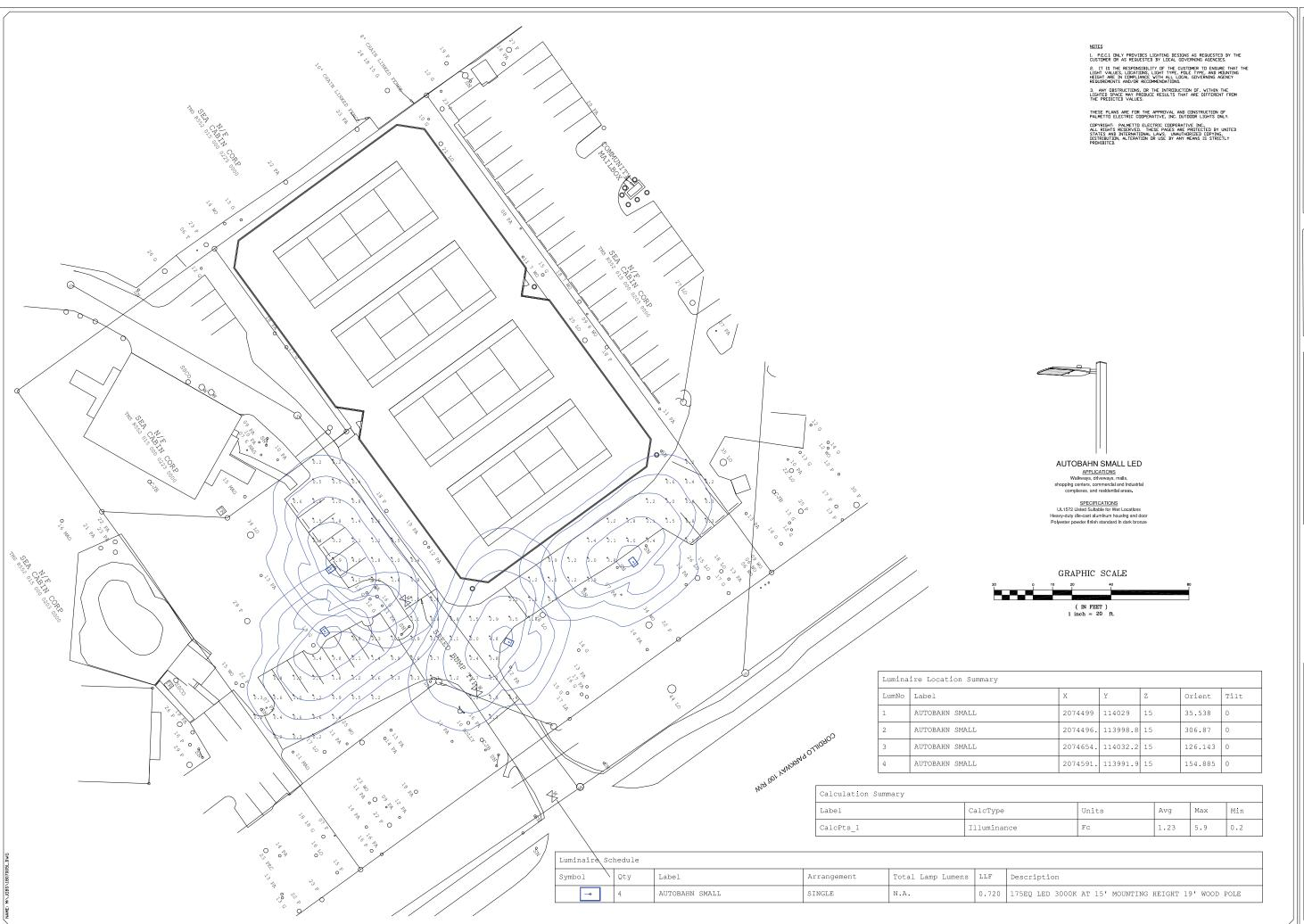
SHEET

C501









ELECTRIC COOPERATIVE,

PALMETTO

1 COOPERATIVE WAY
HARDEEVILLE, SOUTH CAROLINA 28
(843) 208-5551 / FAV '-

ELECTRIC COOPERATIVE INC.
Touchstone Energy**Partner

DESIGNED BY: CHECKED BY: ENG DATE: 7/24/18 1" =30' SCALE: PROJECT NO .: 1807005L

LIGHTING PROPOSAL FOR
CORDILLO COURTS
CORDILLO PARKWAY
HILTON HEAD ISLAND
BEAUFORT COUNTY, SOUTH CAROLINA

Cordillo Tennis Courts Restroom Building 104 Cordillo Parkway DRB-000991-2020 for Final Approval June 10, 2020

The materials and colors proposed are the same as the materials and colors approved for the nearby Lowcountry Celebration Park restroom building.

Thomas and services	Manufacturer	Color	Camula
Siding	HardiePlank	Timber Bark	Sample
Siding Trim	HardiePlank	Cobble Stone (Sample is for color only, trim will be smooth texture)	
Wood Structure and Ceiling	Cabots Semi-Solid Stain	Beechwood Gray	

Tabby Stucco	(To Match Coligny Waterfront Park)	

Roof Panels and Trim	Pac-Clad	Zinc	

DESIGN TEAM/DRB COMMENT SHEET

The comments below are staff recommendations to the Design Review Board (DRB) and do NOT constitute DRB approval or denial.

PROJECT NAME: Co	ordillo Courts	DRB#: DRB	-001209-2020
DATE: 06/17/2020			
RECOMMENDATION: RECOMMENDED COM		rith Conditions	Denial
MISC COMMENTS	/QUESTIONS		